JANUARY 16, 2013 CITY COUNCIL BRIEFING AGENDA CERTIFICATION

This certification is given pursuant to Chapter XI, Section 9 of the City Charter for the City Council Briefing Agenda dated January 16, 2013. We hereby certify, as to those contracts, agreements, or other obligations on this Agenda authorized by the City Council for which expenditures of money by the City are required, that all of the money required for those contracts, agreements, and other obligations is in the City treasury to the credit of the fund or funds from which the money is to be drawn, as required and permitted by the City Charter, and that the money is not appropriated for any other purpose.

Mary K. Suhm	1/11/13 Date
City Manager	
Same Schan for Edward Scott	elulis
Edward Scott	Date
City Controller	

RECEVED

2013 JAN 11 PM 5: 31

CITY SECRETARY DALLAS, TEXAS



COUNCIL BRIEFING AGENDA

January, 16, 2013

Date

General Information

The Dallas City Council regularly meets on Wednesdays beginning at 9:00 a.m. in the Council Chambers, 6th floor, City Hall, 1500 Marilla. Council agenda meetings are broadcast live on WRR-FM radio (101.1 FM) and on Time Warner City Cable Channel 16. Briefing meetings are held the first and third Wednesdays of each month. Council agenda (voting) meetings are held on the second and fourth Wednesdays. Anyone wishing to speak at a meeting should sign up with the City Secretary's Office by calling (214) 670-3738 before 9:00 a.m. on the meeting date. Citizens can find out the name of their representative and their voting district by calling the City Secretary's Office.

Sign interpreters are available upon request with a 48-hour advance notice by calling (214) 670-5208 V/TDD. The City of Dallas is committed to compliance with the Americans with Disabilities Act. *The Council agenda is available in alternative formats upon request*.

If you have any questions about this agenda or comments or complaints about city services, call 311.

Rules of Courtesy

City Council meetings bring together citizens of many varied interests and ideas. To insure fairness and orderly meetings, the Council has adopted rules of courtesy which apply to all members of the Council, administrative staff, news media, citizens and visitors. These procedures provide:

- That no one shall delay or interrupt the proceedings, or refuse to obey the orders of the presiding officer.
- All persons should refrain from private conversation, eating, drinking and smoking while in the Council Chamber.
- Posters or placards must remain outside the Council Chamber.
- No cellular phones or audible beepers allowed in Council Chamber while City Council is in session.

"Citizens and other visitors attending City Council meetings shall observe the same rules of propriety, decorum and good conduct applicable to members of the City Council. Any person making personal, impertinent, profane or slanderous remarks or who becomes boisterous while addressing the City Council or while attending the City Council meeting shall be removed from the room if the sergeant-at-arms is so directed by the presiding officer, and the person shall be barred from further audience before the City Council during that session of the City Council. If the presiding officer fails to act, any member of the City Council may move to require enforcement of the rules, and the affirmative vote of a majority of the City Council shall require the presiding officer to act." Section 3.3(c) of the City Council Rules of Procedure.

Informacion General

El Avuntamiento de la Ciudad de Dallas se reúne regularmente los miércoles en la Cámara del Ayuntamiento en el sexto piso de la Alcaldía, 1500 Marilla, a las 9 de la mañana. Las reuniones informativas se llevan a cabo el primer y tercer miércoles del mes. Estas audiencias se transmiten en vivo por la estación de radio WRR-FM 101.1 y por cablevisión en la estación Time Warner CityCable Canal 16. El Ayuntamiento Municipal se reúne el segundo y cuarto miércoles del mes para tratar asuntos presentados de manera oficial en la agenda para su aprobación. Toda persona que desee hablar durante la asamblea del Avuntamiento, debe inscribirse llamando a la Secretaría Municipal al teléfono (214) 670-3738, antes de las 9 de la mañana del día de la asamblea. Para enterarse del nombre de su representante en el Ayuntamiento Municipal y el distrito donde usted puede votar, favor de llamar a la Secretaría Municipal.

Intérpretes para personas con impedimentos auditivos están disponibles si lo solicita con 48 horas de anticipación llamando al (214) 670-5208 (aparato auditivo V/TDD). La Ciudad de Dallas se esfuerza por cumplir con el decreto que protege a las personas con impedimentos, *Americans with Disabilties Act.* La agenda del Ayuntamiento está disponible en formatos alternos si lo solicita.

Si tiene preguntas sobre esta agenda, o si desea hacer comentarios o presentar quejas con respecto a servicios de la Ciudad, llame al 311.

Reglas de Cortesia

Las asambleas del Ayuntamiento Municipal reúnen a ciudadanos de diversos intereses e ideologías. Para asegurar la imparcialidad y el orden durante las asambleas, el Ayuntamiento ha adoptado ciertas reglas de cortesía que aplican a todos los miembros del Ayuntamiento, al personal administrativo, personal de los medios de comunicación, a los ciudadanos, y a visitantes. Estos reglamentos establecen lo siguiente:

- Ninguna pesona retrasará o interrumpirá los procedimientos, o se negará a obedecer las órdenes del oficial que preside la asamblea.
- Todas las personas deben de abstenerse de entablar conversaciones, comer, beber y fumar dentro de la cámara del Ayuntamiento.
- Anuncios y pancartas deben permanecer fuera de la cámara del Ayuntamiento.
- No se permite usar teléfonos celulares o enlaces electrónicos (pagers) audibles en la cámara del Ayuntamiento durante audiencias del Ayuntamiento Municipal.

"Los ciudadanos y visitantes presentes durante las asambleas del Ayuntamiento Municipal deben de obedecer las mismas reglas de comportamiento, decoro y buena conducta que se aplican a los miembros del Ayuntamiento Municipal. Cualquier persona que haga comentarios impertinentes, utilice vocabulario obsceno o difamatorio, o que al dirigirse al Ayuntamiento lo haga en forma escandalosa, o si causa disturbio durante la asamblea del Ayuntamiento Municipal, será expulsada de la cámara si el oficial que esté presidiendo la asamblea así lo ordena. Además, se le prohibirá continuar participando en la audiencia ante el Ayuntamiento Municipal. Si el oficial que preside la asamblea no toma acción, cualquier otro miembro del Ayuntamiento Municipal puede tomar medidas para hacer cumplir las reglas establecidas, y el voto afirmativo de la mayoría del Ayuntamiento Municipal precisará al oficial que esté presidiendo la sesión a tomar acción." Según la sección 3.3(c) de las reglas de procedimientos del Ayuntamiento.

AGENDA CITY COUNCIL BRIEFING MEETING WEDNESDAY, JANUARY 16, 2013 CITY HALL 1500 MARILLA DALLAS, TEXAS 75201 9:00 A.M.

9:00 am Invocation and Pledge of Allegiance

6ES

Special Presentations

Open Microphone Speakers

<u>VOTING AGENDA</u> 6ES

- 1. Approval of Minutes of the December 5, 2012 City Council Meeting
- Consideration of appointments to boards and commissions and the evaluation and duties of board and commission members (List of nominees is available in the City Secretary's Office)

Briefings 6ES

- A. Dallas/Fort Worth International Airport: Commercial Development Land Use Plan 2012
- B. Proposed 2012 Bond Program Project Implementation Schedule

Lunch

C. Dallas/Fort Worth International Airport Board of Directors Nomination/Appointment Process

ITEMS FOR INDIVIDUAL CONSIDERATION

City Secretary's Office

3. Consideration of appointments to the Dallas/Fort Worth International Airport Board of Directors for Places 1, 5 and 11 (Closed Session, if necessary, Personnel, Sec. 551.074, T.O.M.A.) (List of nominees in the City Secretary's Office)

AGENDA CITY COUNCIL BRIEFING MEETING WEDNESDAY, JANUARY 16, 2013

Closed Session 6ES

Attorney Briefings (Sec. 551.071 T.O.M.A.)

- City of Dallas v. Viceroy Regal, L.P., et al, Cause Nos. CC-11-05626-A and CC-11-05620-E
- City of Dallas vs. All-Tex Pipe & Supply, II, L.P., et al, Cause No. CC-11-02758-D
- Legal issues regarding gas drilling and production.
- <u>National Solid Wastes Management Association et al. v. City of Dallas et al.,</u> Civil Action No. 3:11-cv-03200-0
- Staci Williams v. City of Dallas, Cause No. 3:11-CV-00397-P

Open Microphone Speakers

6ES

The above schedule represents an estimate of the order for the indicated briefings and is subject to change at any time. Current agenda information may be obtained by calling (214) 670-3100 during working hours.

<u>Note</u>: An expression of preference or a preliminary vote may be taken by the Council on any of the briefing items.

A closed executive session may be held if the discussion of any of the above agenda items concerns one of the following:

- 1. Contemplated or pending litigation, or matters where legal advice is requested of the City Attorney. Section 551.071 of the Texas Open Meetings Act.
- 2. The purchase, exchange, lease or value of real property, if the deliberation in an open meeting would have a detrimental effect on the position of the City in negotiations with a third person. Section 551.072 of the Texas Open Meetings Act.
- 3. A contract for a prospective gift or donation to the City, if the deliberation in an open meeting would have a detrimental effect on the position of the City in negotiations with a third person. Section 551.073 of the Texas Open Meetings Act.
- Personnel matters involving the appointment, employment, evaluation, reassignment, duties, discipline or dismissal of a public officer or employee or to hear a complaint against an officer or employee. Section 551.074 of the Texas Open Meetings Act.
- 5. The deployment, or specific occasions for implementation of security personnel or devices. Section 551.076 of the Texas Open Meetings Act.
- 6. Deliberations regarding economic development negotiations. Section 551.087 of the Texas Open Meetings Act.

AGENDA ITEM #3

KEY FOCUS AREA: Make Government More Efficient, Effective and Economical

AGENDA DATE: January 16, 2013

COUNCIL DISTRICT(S): All

DEPARTMENT: City Secretary

CMO: Rosa Rios, 670-5654

MAPSCO: N/A

SUBJECT

Consideration of appointments to the Dallas/Fort Worth International Airport Board of Directors for Places 1, 5 and 11 (Closed Session, if necessary, Personnel, Sec. 551.074, T.O.M.A.) (List of nominees in the City Secretary's Office)

BACKGROUND

The Dallas/Fort Worth (D/FW) International Airport Board was created by agreement between the City of Dallas and the City of Fort Worth. The Dallas City Council is authorized to appoint six (6) members to the Dallas/Fort Worth International Airport Board (Place Nos. 1, 4, 5, 6, 9 and 11). The terms for Places 1, 5 and 11 expire on January 31st of odd-numbered years; and the terms for Places 4, 6 and 9 expire on January 31st of even-numbered years. Per City Council Resolution No. 76-1888, the "duly elected Mayor of the City of Dallas is automatically appointed to fill Place 10."

Previous practice of the City Council has been for City Councilmembers to nominate individuals before terms expire (between October and December), with special attention given to including "persons of all races and ethnicity" (Dallas City Charter, Chapter XXIV, Section 13(d)). Nominees then undergo conflict of interest/background checks and are interviewed by the Transportation and Environment Council Committee (TEC), with final recommendations for appointment being presented to the City Council in mid-January (terms expire on January 31st of each year).

The City Council has the opportunity to appoint individuals recommended by the TEC or make substitute appointments as long as the substitute nominee(s) were interviewed by the TEC. The top three recommended nominees are Regina Montoya, Curtis Ransom, and Forrest Smith.

PRIOR ACTION/REVIEW (COUNCIL, BOARDS, COMMISSIONS)

On November 16, 2011, the City Council approved Resolution No. 11-3106 formalizing the selection process for use in appointing members to the DFW Board.

At its December 10, 2012 meeting, the TEC interviewed all four (4) nominees submitted for possible appointment to the board for places 1, 5 and 11 and subsequently selected Regina Montoya, Curtis Ransom, and Forrest Smith as the top three nominees to recommend to the City Council for appointment. Each nominee is recommended for a two-year term.

FISCAL INFORMATION

No cost consideration to the City.

WHEREAS, pursuant to the CONTRACT and AGREEMENT between the City of Dallas and the City of Fort Worth, as amended, the City Council of the City of Dallas is authorized to appoint six (6) members to the DALLAS/FORT WORTH INTERNATIONAL AIRPORT BOARD, such appointments to be evidenced by a resolution on file in the Dallas city records; and

WHEREAS, each Dallas board member shall be appointed to occupy designated Place Nos. 1, 4, 5, 6, 9, 11 and Place 10 shall at all times be filled by the duly elected Mayor of the City of Dallas; and

WHEREAS, the terms of office of three of the Dallas appointed members serving in Places 01, 05 and 11 expire January 31, 2013;

WHEREAS, Resolution No. 12-0312 was approved by the City Council on January 25, 2012 reappointing Robert Hsueh to Place 04, Bernice J. Washington to Place 06, and Sam Coats to Place 09 with terms to expire January 31, 2014;

WHEREAS, Resolution No. 12-0312 was approved by the City Council on January 25, 2012 appointing Forrest Smith to Place 01, filling an unexpired term with the term to expire January 31, 2013;

WHEREAS, on September 7, 2012, Brenda Reyes resigned creating a vacancy in Place 11;

Now, Therefore,

BE IT RESOLVED BY THE CITY COUNCIL OF THE CITY OF DALLAS:

Section 1: The following individuals are hereby appointed to Places 01, 05 and 11 on the DALLAS/FORT WORTH INTERNATIONAL AIRPORT BOARD with terms to expire January 31, 2015:

_	 		

Section 2: That, upon selection of individuals to serve on the DFW Board, the City Secretary's Office shall assign these individuals to one of the available board places.

Section 3: That this resolution shall take effect immediately from and after its passage in accordance with the provisions of the Charter of the City of Dallas, and it is accordingly so resolved.

Memorandum



DATE January 11, 2013

The Honorable Mayor and Members of the City Council

Dallas/Fort Worth International Airport Briefing on Commercial Development Land Use Plan 2012

On January 16, 2013, the City Council will be briefed on the Commercial Development Land Use Plan 2012. John Terrell, Vice President of Commercial Development will present the attached briefing.

Please let me know if you have questions or need additional information.

Mary K. Suhm City Manager

Attachment

c: Thomas P. Perkins, Jr., City Attorney
Rosa Rios, City Secretary
Craig Kinton, City Auditor
Daniel Solis, Administrative Judge
A.C. Gonzalez, First Assistant City Manager
Ryan S. Evans, Assistant City Manager
Forest E. Turner, Assistant City Manager
Joey Zapata, Assistant City Manager
Jeanne Chipperfield, Chief Financial Officer
Stephanie Cooper, Assistant to the City Manager



Dallas/Fort Worth International Airport Commercial Development Department

Dallas City Council Briefing Commercial Development Land Use Plan 2012 January 16, 2013

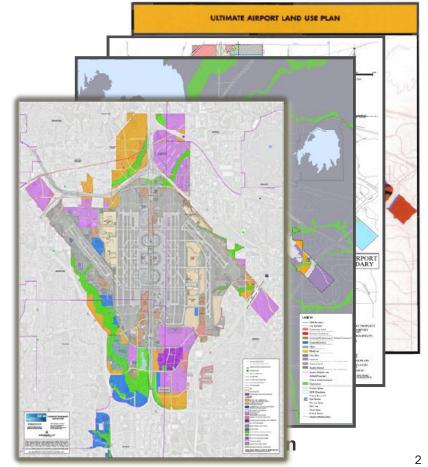


A Land Use Plan has always been in place and provides the basis and

framework for long-term development.

The current 2012 plan contains fundamental elements of the 1967, 1974, 1987, 1997, 2001, and 2007 plans

- Defines both direct aviation uses and indirect non-aviation commercial uses
- Promotes the highest and best use for compatible development that is enduring, sustainable and financially sound
- Leverages uniqueness of the DFW Airport identity and experience
- 2007 plan approved by the DFW Board and the FAA

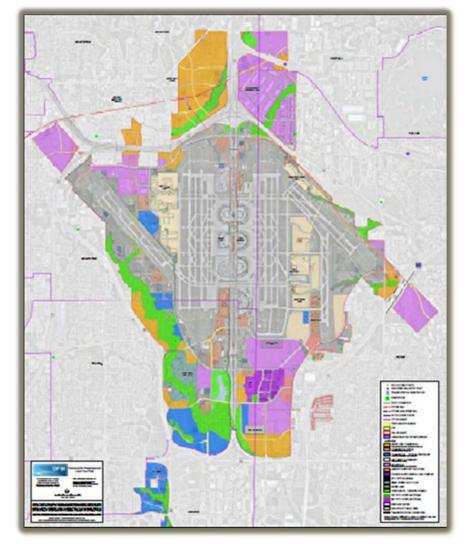


2012 Land Use Plan



Commercial Development Land Use Plan 2012







Project Outline

DEFINITION	 The Commercial Development Land Use Plan is: A guideline, not a zoning document Reflects a vision for existing and future commercial land uses at DFW Land use plan map and land use category descriptions
PURPOSE	 To provide a general pattern for the location, distribution and character of future commercial land uses at DFW, compatible with existing airport components Impacted by the physical, environmental, economic, and operational conditions at DFW Intended to balance vision, constraints, and flexibility
BACKGROUND	•Updated periodically to reflect changes in market conditions, the Airport Layout Plan, various airport master plans (such as utilities and transportation), and other factors

•The last plan update occurred in 2007



Mapping Update

- Reflect changes in the Airports property limits and ownerships interests while reviewing & validating current land use areas and designations
- Addresses Commercial Real Estate Market Information
- Land Use District Refinements
- Thoroughfare Updates
- Airfield Strategies (Coordination with the Airfield and Cargo Master Plan)
- Passenger Rail / TOD
- Gas Leasehold Limits
- Parking Strategies
- Host City Coordination Meetings
- Airport Stakeholder Concurrence Meetings (Exec. Staff, CDCT, and Task Force)



Timeline

Mapping Workshops	JanFeb. 2012
Grapevine - Host City Meeting	April 2, 2012
Euless – Host City Meeting	April 9, 2012
Coppell – Host City Meeting	April 13, 2012
Irving - Host City Meeting	April 30, 2012
Airport Stakeholder Final Meeting	May 14, 2012
Board Briefing and Presentation	June 7, 2012
Board Approval	July 12, 2012
Task Force Review	November 29, 2012
Owner City Briefings	Dec. 2012-Jan. 2013



Project Update

International Commerce Park



International Commerce Park









- Started in 2001
- 376 net leasable acres
- Total of 6,373,000 SF of building space at build-out
- Recently leased additional 63 acres



Project Update

Sikorsky/CTI



Sikorski/CTI Facility



- Leased in May 2008
- Includes state-of-the-art "Whirl Tower"
- Lease premises 9.64 acres



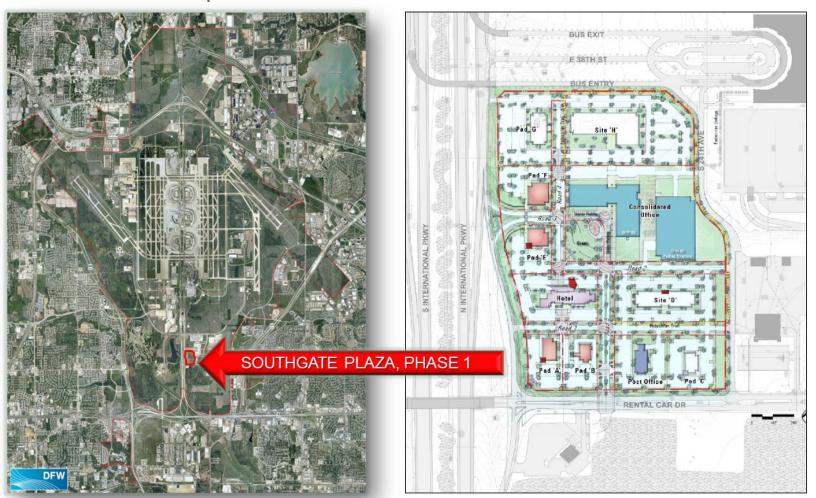
Project Update

Southgate Plaza



Southgate Plaza

Aerial Location Map





Southgate Plaza

Development Components

- 32 acre development comprised of office, retail/restaurant and hospitality uses
 - Restaurant/Retail pad sites
 - 6 acres
 - Consolidated Headquarters complex and parking garage
 - 6.5 acres
 - Hyatt Place limited service hotel
 - 2.1 acres
 - USPS facility
 - 1.6 acres
 - Future Development
 - 10.7 acres for office, retail and hospitality uses (extended stay)





Anchor Facilities at Southgate Plaza







Project Update

Founders' Plaza

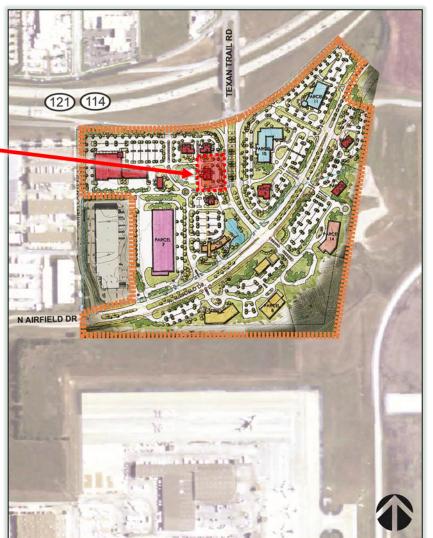


Founders' Plaza Phase 1

Airport Plazas Development

Approximately 3 acresite with Fuel Station,
Convenience Store and
Food Court, Car Wash,
Light Auto Repair Shop
and Banking Center







Founders' Plaza Conceptual Images











Project Update

Coppell Industrial



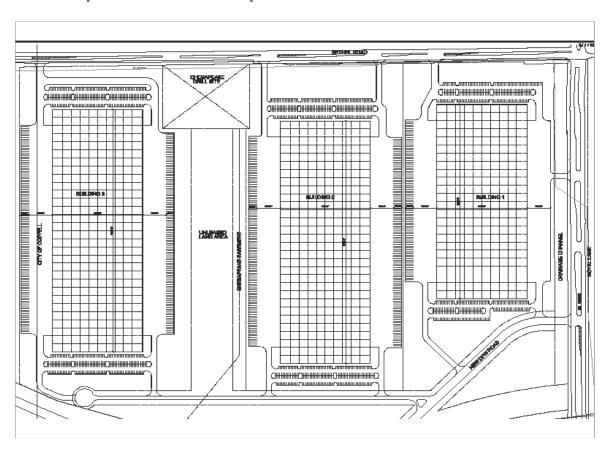
Coppell Industrial

Proposed Development

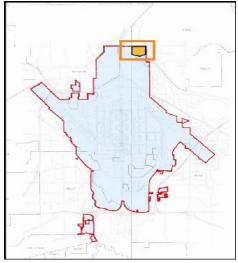
- Concept plan for three industrial buildings
- Working with two developers (one Build-to-Suit and two spec buildings)
- Coppell agreed to a tax-sharing Inter-local Agreement (ILA), which was executed on September 11, 2012



Coppell IndustrialProposed Development









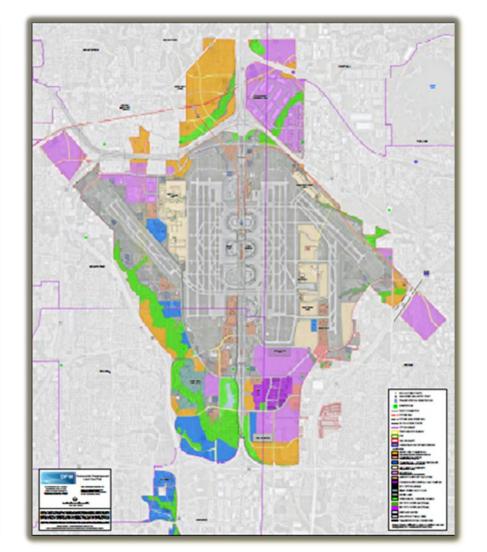
Dallas/Fort Worth International Airport Commercial Development Department

Dallas City Council Briefing Commercial Development Land Use Plan 2012 January 16, 2013



Land Use Plan Map

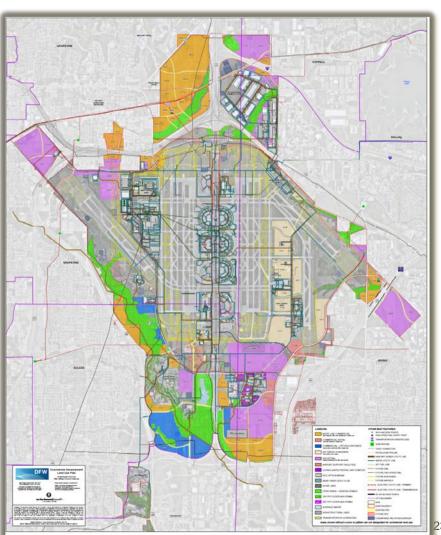






Undeveloped Land Use Map





Memorandum



DATE January 11, 2013

The Honorable Mayor and Members of the City Council

Proposed 2012 Bond Program Project Implementation Schedule Briefing January 16, 2013 Council Meeting

On Wednesday, January 16, 2013, the City Council will be briefed on the Proposed 2012 Bond Program Project Implementation Schedule. The briefing materials are attached for your review.

Please let me know if you have questions or need additional information.

Jill A. Jordan, P.E. Assistant City Manager

Attachment

c: The Honorable Mayor and Members of the City Council

Mary K. Suhm, City Manager

Thomas P. Perkins, Jr., City Attorney

Rosa Rios, City Secretary

Craig Kinton, City Auditor

Honorable Daniel F. Solis, Administrative Judge

A.C. Gonzalez, First Assistant City Manager

Ryan S. Evans, Assistant City Manager

Forest E. Turner, Assistant City Manager

Joey Zapata, Assistant City Manager

Jeanne Chipperfield, Chief Financial Officer

Jack Ireland, Director, Financial Services

Edward Scott, Director, Controller's Office

Frank Librio, Public Information Officer

Stephanie Cooper, Assistant to the City Manager, Mayor and Council Office

Rick Galceran, P.E., Director, Public Works Department

Proposed 2012 Bond Program Project Implementation Schedule

City Council Briefing January 16, 2013

Factors that Influence the Scheduling of the 2012 Bond Program Projects

- Ability to pay debt debt capacity
- Matching commercial paper usage to debt and projects
- Managing projects in an efficient and effective manner

Financial Criteria for Issuing Bonds

- Primary factor in determining the schedule for implementation of the bond projects is financial capacity which assumes:
 - Conservative growth in the value of the ad valorem tax base
 - No change in the tax rate allocated to the debt service fund
- Beginning in FY 2010-11, a \$350m commercial paper program has been used to provide short-term financing and "just-in-time-borrowing" as projects are implemented
- Commercial paper is being used for 1998, 2006, and 2012 bond program projects
- Voter approved general obligation bonds will be issued each year to take-out or retire the commercial paper with permanent long-term financing

Managing Projects Efficiently & Effectively

- Protection of Property and lives are primary considerations for prioritizing projects
- Higher priority is given to projects with a higher technical ranking
- Economic Development projects that are "Now Ready" are priority scheduled
 e.g. The Canyon project
- Partnering Entities with "Now Ready" projects are given priority schedule
 e.g. Mt. Creek Parkway, Trails
- Projects are grouped to achieve Economies of Scale
- Projects are geographically distributed
- Projects requiring design prior to construction such as Alleys, Street
 Reconstruction, Complete Streets & Trails require more time, with the design
 lasting around 12 month and construction lasting 6 to 12 months

Overview of Implementation of Projects of Citywide Significance

- Houston St. Viaduct Design FY 14, Construction FY 16
- West Dallas Gateway Design FY 13-15, Construction FY 17
- Able Pump Station Construction FY 14
- Mill Creek, Peaks Branch, State-Thomas Flood Protection & Storm Drainage – Easement & other preparation FY13-14, Construction FY 15

Overview of Implementation of Economic Development Projects

- The Canyon Colorado Blvd. Extension Design & Phase I Construction - FY 13 \$1.5m & FY 14 \$2.5m; Phase II Construction FY 16 \$6m
- UNT Transit Oriented Development
 - FY13 \$750K, FY14 \$2m & FY16 \$2.25m
- Economic Development & Housing Demand Driven Projects
 - FY 13 \$4m, FY14 \$15.25m, FY15 \$7.5m & FY16 \$13.25m

Highlights for 2013 Drainage Projects

- Design of various Erosion Control projects Flood Protection & Storm Drainage
- Design of Bahama Dr. Storm Drainage System Flood Protection & Storm Drainage
- Construction of Mockingbird Ln. & McKamy Swale Storm Drainage Systems - Flood Protection & Storm Drainage

Highlights for 2013 Street Projects

- Design of Complete Streets Lamar St., Greenville Ave., Jefferson Blvd., Davis St. & Grand Ave.
- Design of Alleys All Alley Petition and Alley Reconstruction projects
- Design of Thoroughfare Highland Rd.
- Design of all Street Petition & Target Neighborhood Street projects

 includes Arizona Ave., McVey Ave., Gardenview Dr., Fernheath
 Ln.,
 - Gooch St., Hughes Ln., Holly Hill Dr.
- Resurfacing Major Streets Includes Alpha Rd., Jefferson Blvd.,
 Inwood Rd., Dumbarton St., Mockingbird Ln., & St. Augustine Rd.
- Construction of Sidewalks and Barrier Free Ramps As demand dictates

2012 Bond Program Annual Project Awards by Category

				<u> </u>		
Category	FY 2012-13	FY 2013-14	FY 2014-15	FY 2015-16	FY 2016-17	Total
Proposition 1: Street and Transportation Improv	ements					
Alley Petitions	291,450) -	1,651,550	_	_	1,943,000
Alley Reconstructions	3,327,16		18,853,935	-	-	22,181,100
Bridge Repair - Houston St Viaduct	-		<u>-</u>	10,980,000	-	12,200,000
Complete Streets	2,061,19		7,981,805	, , , <u>-</u>	3,944,170	22,177,500
West Dallas Gateway	3,430,00	0 1,715,000	-	-	29,155,000	34,300,000
Intergovernmental Partnerships	700,000		6,701,000	1,714,300	· · · · -	16,948,500
Sidewalk Improvements	876,30	935,200	450,000	-	-	2,261,500
Street Petitions	1,120,78	5 -	5,643,320	-	707,795	7,471,900
Street Reconstruction - Local	-	3,697,095	-	20,950,205	-	24,647,300
Street Reconstruction - Thoroughfare	-	2,736,570	-	15,507,230	-	18,243,800
Street Resurfacing	12,298,90	11,283,800	9,398,130	13,920,100	15,306,270	62,207,200
Target Neighborhoods	1,543,77	-	8,748,030	-	-	10,291,800
Thoroughfares	183,67	5 -	298,170	1,040,825	1,689,630	3,212,300
Trails	962,76	2,418,105	5,455,640	13,702,595	-	22,539,100
Proposition 1 Totals	\$ 26,796,00	0 \$40,029,300	\$65,181,580	\$77,815,255	\$50,802,865	\$ 260,625,000
Proposition 2: Flood Protection & Storm Draina	ge					
Erosion Control	46,27	5 262,225	-	1,736,955	9,842,745	11,888,200
Flood & Storm Drainage	3,696,35	91,700,000	219,090,450	-	-	314,486,800
Proposition 2 Totals	\$ 3,742,62	5 \$ 91,962,225	\$ 219,090,450	\$ 1,736,955	\$ 9,842,745	\$ 326,375,000
Proposition 3: Economic Development & Housing	ng					
The Canyon Colorada Blad Extension	1 500 000	2,500,000		6,000,000		10 000 000
The Canyon – Colorado Blvd. Extension	1,500,00	2,500,000	<u>-</u>		-	10,000,000
Eco Development, Housing and UNT Transit Oriented Development	4,750,00	0 17,250,000	7,500,000	15,500,000	-	45,000,000
Proposition 3 Totals	\$ 6,250,000	3 19,750,000	\$ 7,500,000	\$ 21,500,000	-	\$ 55,000,000
TOTAL	\$ 36,788,62	5 \$ 151,741,525	\$ 291,772,030	\$ 101,052,210	\$ 60,645,610	\$ 642,000,000

2012 Bond Program - Next Steps

- Award first year group of engineering design projects in Summer
 2013
- Award first year street resurfacing in May and sidewalk projects as demand dictates

Appendix A

Implementation Schedule 2012 Bond Program Projects by Proposition and by Year

Appendix B

Implementation Schedule 2012 Bond Program Projects by Council District and by Year

2012 Bond Program - Sales Schedules

Proposition Category Location	CD	Total	FY2013	FY2014	FY2015	FY2016	FY2017
Economic Development and Housing							
Economic Development and Housing	g						
Canyon Boulevard		\$10,000,000	\$1,500,000	\$2,500,000		\$6,000,000	
Economic Development Demand Drive Projects	en	\$20,000,000		\$9,250,000	\$4,500,000	\$6,250,000	
Housing Demand Driven Projects		\$20,000,000	\$4,000,000	\$6,000,000	\$3,000,000	\$7,000,000	
UNT Transit Oriented Development		\$5,000,000	\$750,000	\$2,000,000		\$2,250,000	
Summary for 'Category' = Ed	conomic Developme	nt and Housing (4	detail records)				
Sum		\$55,000,000	\$6,250,000	\$19,750,000	\$7,500,000	\$21,500,000	
Summary for 'Proposition' = Economic Development and	l Housing (4 detail re	ecords)					
Sum		\$55,000,000	\$6,250,000	\$19,750,000	\$7,500,000	\$21,500,000	

Friday, January 11, 2013

Page 1 of 31

Proposition Category Location	CD	Total	FY2013	FY2014	FY2015	FY2016	FY2017
Flood Protection and Storm Drainage							
Erosion Control							
Abrams Road Bridge - hike & bike trail	10	\$48,000				\$7,200	\$40,800
Anderson Bonner Park Site 1 - hike & bike trail (WRC 164)	11	\$231,400				\$34,710	\$196,690
Audelia 11601 (Audelia Branch - E. Bank downstream of Audelia Bridge)	10	\$617,700				\$92,655	\$525,045
Bainbridge 2733	8	\$91,400				\$13,710	\$77,690
Beechmont Dr. 2507	9	\$54,800				\$8,220	\$46,580
Blackstone 2709	8	\$114,300				\$17,145	\$97,155
Blackstone 2729	8	\$91,400				\$13,710	\$77,690
Blackstone 2745	8	\$220,500				\$33,075	\$187,425
Blue Ridge 3721	3	\$123,500				\$18,525	\$104,975
Burninglog 13156	11	\$68,600				\$10,290	\$58,310
Caracas 5410 and 5416	5	\$171,400				\$25,710	\$145,690
Cavender 445	4	\$73,100				\$10,965	\$62,135
Cedar Springs 5910	2	\$185,100				\$27,765	\$157,335
Church Road 9233	10	\$160,000				\$24,000	\$136,000
Clarendon 3435	1	\$111,200				\$16,680	\$94,520
Clubhouse Circle 6523 and 6527	11	\$114,300				\$17,145	\$97,155
Colorado (W) 705	3	\$77,700				\$11,655	\$66,045
Country Brook Pond between Park Grove Ln and Quail Hollow Rd	12	\$40,000				\$6,000	\$34,000
Deep Hill Circle 2671, 2675, 2679, 2683	3	\$553,500				\$83,025	\$470,475
Dixon Branch at Easton Road	9	\$182,800				\$27,420	\$155,380
Fair Oaks Crossing 8201	10	\$114,300				\$17,145	\$97,155

Friday, January 11, 2013

Page 2 of 31

Proposition Category Location	CD	Total	FY2013	FY2014	FY2015	FY2016	FY2017
Flood Protection and Storm Drainage							
Erosion Control							
Fair Oaks Crossing 8849	10	\$285,600				\$42,840	\$242,760
Five Mile Pkwy W. 922	4	\$222,400				\$33,360	\$189,040
Glen Oaks 816	4	\$137,100				\$20,565	\$116,535
Glendale Park Site 1 - Pavilion	5	\$68,600				\$10,290	\$58,310
Glendale Park Site 3 - S. of footbridge	5	\$34,300				\$5,145	\$29,155
Glendale Park Site 4 - N. of footbridge	5	\$34,300				\$5,145	\$29,155
Green Oaks Circle 9032	10	\$137,100				\$20,565	\$116,535
Greenville Avenue 9320/Vista View 8915	10	\$197,700				\$29,655	\$168,045
Hampton Road (S) 3817	3	\$228,500				\$34,275	\$194,225
Harry Moss Park Site 1 - S. of pedestrian bridge	10	\$68,600				\$10,290	\$58,310
Healey 2116 and Kingsman 9869	9	\$137,100				\$20,565	\$116,535
Kalani 6323	11	\$79,100				\$11,865	\$67,235
Kiesthill Drive 3431	3	\$222,400				\$33,360	\$189,040
Kildare 4927	5	\$85,700				\$12,855	\$72,845
Kiltartan 1511	9	\$177,900				\$26,685	\$151,215
Kiowa Parkway Hike and Bike Trail	11	\$82,300				\$12,345	\$69,955
Lanett Circle N. 10741	10	\$142,800				\$21,420	\$121,380
Langdale Circle 8668 and 8656	10	\$285,600				\$42,840	\$242,760
Lyre Lane 6909 and Chantilly Court 6916	9	\$68,600				\$10,290	\$58,310
Martin Weiss Park Site 1 - Pavilion	1	\$68,600				\$10,290	\$58,310
Martin Weiss Park Site 3 - Pedestrian Bridge	1	\$34,900				\$5,235	\$29,665
Mercedes 6607, 6615, 6621	9	\$114,300				\$17,145	\$97,155

Friday, January 11, 2013

Page 3 of 31

Proposition	Category Location	CD	Total	FY2013	FY2014	FY2015	FY2016	FY2017
Flood Prot	ection and Storm Drainage							
Erc	osion Control							
	Pagewood 10553	11	\$29,700				\$4,455	\$25,245
	Rocky Branch @ Middle Downs Sites 1, 2, 3, 4	10	\$666,300				\$99,945	\$566,355
	Rosemont Rd. 7322	5	\$114,300				\$17,145	\$97,155
	Royal Lane 7832 and 7920	11	\$493,600				\$74,040	\$419,560
	Royal Lane 9750 (Jackson Branch - E. Bank downstream of Royal Bridge)	10	\$259,400				\$38,910	\$220,490
	Skillman 7920 (Jackson Branch - E. Bank downstream of Skillman Br)	10	\$518,900				\$77,835	\$441,065
	Skillman 8109	10	\$163,400				\$24,510	\$138,890
	Sperry St. 3220	9	\$84,000				\$12,600	\$71,400
	Spring Grove 13316	11	\$74,000				\$11,100	\$62,900
	Spring Valley 8444	11	\$297,100				\$44,565	\$252,535
	Springwater 9204, 9210, 9216	9	\$297,100				\$44,565	\$252,535
	Squaw Valley 17628	12	\$91,400				\$13,710	\$77,690
	Summer Creek Circle 6121, 6123, 6125,6127,6139,6141	9	\$434,200				\$65,130	\$369,070
	Sunland Street 11825	9	\$45,700				\$6,855	\$38,845
	Tamarack 1745, 1739, 1751	9	\$308,500	\$46,275	\$262,225			
	Tranquilla Dr. 1251	9	\$109,700				\$16,455	\$93,245
	Turtle Creek Greenbelt Site 1 - bike trail	14	\$222,800				\$33,420	\$189,380
	Twin Creek 9726	9	\$123,500				\$18,525	\$104,975
	Twin Falls Park Trail	5	\$257,100				\$38,565	\$218,535
	Whitehurst 9727 (Jackson Branch - E. Bank upstream of Whitehurst Br)	10	\$345,900				\$51,885	\$294,015

Friday, January 11, 2013

Page 4 of 31

Proposition Category Location	CD	Total	FY2013	FY2014	FY2015	FY2016	FY2017
Flood Protection and Storm Drainage							
Erosion Control							
Whitehurst 9730 (Audelia Branch - W. Bank downstream of Whitehurst)	10	\$444,800				\$66,720	\$378,080
Wild Oak 2488	7	\$148,300				\$22,245	\$126,055
Summary for 'Category' = Erosion Cor	trol (65 d	detail records)					
Sum		\$11,888,200	\$46,275	\$262,225		\$1,736,955	\$9,842,745
Flood and Storm Drainage							
Bahama Drive Relief System	3	\$577,000	\$86,550		\$490,450		
Levee Drainage System - Sump A (Able Pump Station)		\$91,700,000		\$91,700,000			
McKamy Swale from Mapleshade Ln to Villa Rd	12	\$1,309,800	\$1,309,800				
Mill Creek, Peaks Branch and State Thomas		\$218,600,000			\$218,600,000		
Mockingbird Ln from Maple Ave to Forest Park Blvd	2	\$2,300,000	\$2,300,000				
Summary for 'Category' = Flood and S	torm Dra	inage (5 detail reco	ords)				
Sum		\$314,486,800	\$3,696,350	\$91,700,000	\$219,090,450		
Summary for 'Proposition' = Flood Protection and Storm Drainage	(70 deta	il records)					
Sum		\$326,375,000	\$3,742,625	\$91,962,225	\$219,090,450	\$1,736,955	\$9,842,745

Friday, January 11, 2013

Page 5 of 31

Proposition Category Location	CD	Total	FY2013	FY2014	FY2015	FY2016	FY2017
Street and Transportation							
Alley Petition							
Alley between Bishop Avenue and Haines Avenue from Neches Street to Wickford Street	1	\$171,400	\$25,710		\$145,690		
Alley between Hibernia Street and McKinney Avenue from Routh Street to Boll Street	14	\$94,300	\$14,145		\$80,155		
Alley between Hibernia Street and State Street from Boll Street to Worthington Street	14	\$91,800	\$13,770		\$78,030		
Alley between Hurley Way and Lenel Place from Williamsburg Road to "T" alley south of Walnut Hill Lane	13	\$202,000	\$30,300		\$171,700		
Alley between Idaho Ave and Maryland Ave from Holden Ave an estimated 250' south to Dallas Power & Light property	4	\$85,700	\$12,855		\$72,845		
Alley between Manana Drive and Park Lane from Larga Drive to Marsh Lane	6	\$391,800	\$58,770		\$333,030		
Alley between Mt. Nebo Street and Mt. Shasta Street from Mt. Royal Street to Mt. Ranier Street	1	\$251,000	\$37,650		\$213,350		
Alley between State Street and Thomas Avenue from Routh Street to Boll Street	14	\$91,800	\$13,770		\$78,030		
Alley southwest and parallel to Shoreview Road from Forest Trail to Nimrod Trail	10	\$189,800	\$28,470		\$161,330		
Bluffman Drive, Castle Hills Drive & Lovingood Dr Lovingood Dr Loud Dr.	8	\$226,500	\$33,975		\$192,525		
Capps Dr & Rexford Dr from. Lemmon Ave parallel to Glencrest Ln	14	\$146,900	\$22,035		\$124,865		
Summary for 'Category' = Alley Petition	n (11 deta	il records)					
Sum		\$1,943,000	\$291,450		\$1,651,550		
Alley Reconstruction							
Aldwick Dr (8805-9031) And Fenchurch Rd (8904-9020) A8409	10	\$218,000	\$32,700		\$185,300		
Allencrest Ln (4608-4732) And Forest Ln (4609- 4719) A5246	13	\$209,400	\$31,410		\$177,990		

Friday, January 11, 2013

Page 6 of 31

Proposition	Category Location	CD	Total	FY2013	FY2014	FY2015	FY2016	FY2017
Street and	Transportation							
Al	ley Reconstruction							
	Allencrest Ln (4807-4931) And Nashwood Ln (4808-4918) A5244	13	\$274,000	\$41,100		\$232,900		
	Alto Caro Dr (7305-7447) And Clearhaven Dr (7306-7446) A9167	12	\$260,200	\$39,030		\$221,170		
	Amberwood Rd (16101-16239) And Wickerwood Dr (6401-6535) A9726	12	\$347,000	\$52,050		\$294,950		
	Arapaho Rd (7630-7630) And El Padre (7707-7707) A9260	12	\$188,800	\$28,320		\$160,480		
	Azalea Ln (6121-6339) And Royalton Dr (6142 6342) A8946	2- 11	\$253,900	\$38,085		\$215,815		
	Azalea Ln (7107-7239) And Currin Dr (7106-7238) A8773	11	\$258,700	\$38,805		\$219,895		
	Baxtershire Dr (7110-7250) And Eudora Dr (7109-7239) A8730	11	\$273,400	\$41,010		\$232,390		
	Beauty Ln (10804-11030) And Royal Ln (3461 3461) A5447	- 13	\$317,200	\$47,580		\$269,620		
	Blue Mesa Dr (6834-6922) And Hillcrest Rd (17702-17726) A10597	12	\$182,300	\$27,345		\$154,955		
	Boca Bay Dr (4109-4263) And Shady Bend Dr (4110-4264) A5528	13	\$376,600	\$56,490		\$320,110		
	Brookview Dr (4400-4538) And Gloster Rd (4407-4533) A3086	13	\$295,500	\$44,325		\$251,175		
	Buxhill Dr (9405-9735) And Lanshire Dr (9408 9636) A8389	- 10	\$310,400	\$46,560		\$263,840		
	Buxhill Dr (9406-9734) And Shady Dale Ln (9607-9735) A8390	10	\$244,500	\$36,675		\$207,825		
	Caruth Blvd (7403-7543) And Colgate Ave (7402-7542) A3880	13	\$241,000	\$36,150		\$204,850		
	Catamore Ln (3117-3185) And Flowerdale Ln (3112-3162) A11081	13	\$195,800	\$29,370		\$166,430		
	Caulfield Dr (6701-6805) And Spanky Branch Ct (6904-7000) A9551	12	\$203,500	\$30,525		\$172,975		

Friday, January 11, 2013

Page 7 of 31

Proposition	Category Location	CD	Total	FY2013	FY2014	FY2015	FY2016	FY2017
Street and	Transportation							
Al	ley Reconstruction							
	Cedar Bend Dr (12317-12417) A5499	13	\$191,900	\$28,785		\$163,115		
	Cedarbrush Dr (3809-3951) And Goodfellow I (3810-3948) A5588	Or 13	\$305,800	\$45,870		\$259,930		
	Chapel Downs Dr (3108-3256) And Timbervie Rd (3111-3253) A5691	w 13	\$349,000	\$52,350		\$296,650		
	Chattington Dr (7403-7439) And Meandering (15105-15115) A9290	기 12	\$180,300	\$27,045		\$153,255		
	Chattington Dr (7507-7625) And Woodstone L (7524-7624) A9309	.n 12	\$185,300	\$27,795		\$157,505		
	Chesterton Dr (10206-10432) And Walnut Hill Ln (10201-10201) A8448	10	\$302,100	\$45,315		\$256,785		
	Chiswell Rd (9707-9747) And Lanshire Dr (9718-9738) A8384	10	\$85,700	\$12,855		\$72,845		
	Churchill Way (6824-6838) And Hillcrest Rd (12361-12361) A8884	11	\$90,700	\$13,605		\$77,095		
	Claren Ct (7114-7122) And Judi Ct (7104-7112) A10634	12	\$162,500	\$24,375		\$138,125		
	Clearhaven Dr (7206-7246) And Alto Caro Dr (7249-7279) A9160	12	\$125,100	\$18,765		\$106,335		
	Coach Light Rd (7204-7260) And Pecan Ridg Dr (7322-7346) A6160	e 8	\$316,100	\$47,415		\$268,685		
	Coral Gables Dr (3608-3660) And Pallos Verdas Dr (3627-3675) A5411	13	\$186,000	\$27,900		\$158,100		
	Country Brook Dr (4204-4328) A10502	12	\$270,300	\$40,545		\$229,755		
	Crest Brook Dr (11311-11439) And Parkchester Dr (11402-11468) A8905	11	\$343,700	\$51,555		\$292,145		
	Cromwell Dr (12112-12132) And High Mesa E (3404-3416) A5324	r 13	\$81,700	\$12,255		\$69,445		
	Daybreak Dr (2303-2715) And Harbinger Ln (2304- 2612) A10351	12	\$429,800	\$64,470		\$365,330		

Friday, January 11, 2013

Page 8 of 31

Proposition	Category	Location	CD	Total	FY2013	FY2014	FY2015	FY2016	FY2017
Street and	Transpor	tation							
All	ley Reconst	ruction							
		ey Dr (3920-3980) And Clear Cove 3951) A5561	13	\$318,700	\$47,805		\$270,895		
	Del Roy D (5208-543	r (5209-5439) And Preston Haven Dr 8) A8974	13	\$296,400	\$44,460		\$251,940		
	Delmeta D (6810-695	0r (6811-6957) And Quarterway Dr 0) A9242	11	\$296,800	\$44,520		\$252,280		
		r (6321-6415) And Earthwind Dr 222) A9589	12	\$136,500	\$20,475		\$116,025		
	Earthwind (6001-610	Dr (17101-17409) And Campbell Rd 1) A9582	12	\$508,200	\$76,230		\$431,970		
	El Padre L (7706-774	n (7707-7747) And El Santo Ln 6) A9257	12	\$156,400	\$23,460		\$132,940		
	Estate Ln (9909-994	(10111-10171) And Caribou Trl 9) A8686	10	\$165,400	\$24,810		\$140,590		
	Fallmeado Way (1480	ow Ln (7612-7668) And Meandering 00-14800) A9273	12	\$220,400	\$33,060		\$187,340		
	Fox Hill Ln 1031) A63	n (5949-5977) and W. Red Bird (1007- 58	4	\$115,600	\$17,340		\$98,260		
		Trl (6203-6251) And Bentwood Trl 7) A10666	12	\$169,600	\$25,440		\$144,160		
		Ln (2303-2423) And Kingsridge Dr 4) A10354	12	\$215,100	\$32,265		\$182,835		
		Ln (2503-2623) And Kingsridge Dr 4) A10349	12	\$214,700	\$32,205		\$182,495		
		d (17726-17820) And Blue Mesa Dr 0) A10597	12	\$129,500	\$19,425		\$110,075		
		d (17920-18014) And Bremerton Dr 1) A10597	12	\$133,000	\$19,950		\$113,050		
	Hillfawn C (7938-799	ir (7905-7947) And Woodstone Ln 2) A9246	12	\$135,200	\$20,280		\$114,920		
		nd Dr (5211-5315) And River Hill Cir 4) A10672	12	\$159,900	\$23,985		\$135,915		

Friday, January 11, 2013

Page 9 of 31

Proposition	Category Location	CD	Total	FY2013	FY2014	FY2015	FY2016	FY2017
Street and	Transportation							
Al	ley Reconstruction							
	Hilton Head Dr (5310-5420) And Harbor Town Dr (5305-5323) A18125	12	\$181,200	\$27,180		\$154,020		
	Indian Springs Rd (7609-7679) And Tophill Ln (7614-7652) A9319	12	\$177,000	\$26,550		\$150,450		
	Ivywood Dr (807-955) And Havenwood Dr (806- 948) A6501	8	\$263,700	\$39,555		\$224,145		
	Kingsridge Dr (2307-2627) And Silverthorne Dr (2304-2516) A10345	12	\$421,900	\$63,285		\$358,615		
	Kirnwood Dr (306-426) And Ryanridge Dr (7729-7769) A6542	8	\$157,700	\$23,655		\$134,045		
	Knollview Dr (14810-14856) And Tophill Cir (7105-7115) A9244	11	\$143,500	\$21,525		\$121,975		
	La Avenida Dr (7505-7607) And Meandering Way A9187	12	\$183,800	\$27,570		\$156,230		
	La Avenida Dr (7607-7747) And La Bolsa Dr (7616-7748) A9186	12	\$322,500	\$48,375		\$274,125		
	La Cabeza (7707-7765) And Scotia (7702-7718) A9118	12	\$176,800	\$26,520		\$150,280		
	La Cosa Dr (7604-7760) And Chalkstone Dr (7605-7747) A9262	12	\$423,900	\$63,585		\$360,315		
	La Cosa Dr (7705-7761) And El Padre Ln (7706-7746) A9258	12	\$156,000	\$23,400		\$132,600		
	La Cosa Dr (7804-7960) And Fallmeadow Ln (7931-7997) A9265	12	\$296,800	\$44,520		\$252,280		
	La Manga Dr (7707-7765) And La Cabeza Dr (7708-7764) A9119	12	\$178,500	\$26,775		\$151,725		
	Lacehaven Dr (14907-14957) And Knollview Dr (14908-14944) A9299	12	\$249,500	\$37,425		\$212,075		
	Lafayette Way (6207-6263) And Prestoncrest Ln (6206-6262) A8878	11	\$183,800	\$27,570		\$156,230		
	Lakemere Dr (9807-9951) And Crestwick Dr (9806-9940) A8318	10	\$304,500	\$45,675		\$258,825		

Friday, January 11, 2013

Page 10 of 31

Proposition	Category Location	CD	Total	FY2013	FY2014	FY2015	FY2016	FY2017
Street and	Transportation							
Al	ley Reconstruction							
	Lavendale Ave (6111-6339) And Azalea Ln (6118-6338) A8948	11	\$292,400	\$43,860		\$248,540		
	Lavendale Ave (6120-6338) And Royal Ln (6121-6339) A8951	11	\$265,900	\$39,885		\$226,015		
	Lavendale Ave (6404-6474) And Royal Ln (6405-6475) A8967	11	\$229,200	\$34,380		\$194,820		
	Lavendale Ave (6405-6441) And Royalton Dr (6456-6480) A8952	11	\$156,900	\$23,535		\$133,365		
	Lavendale Ave (6908-7048) And Royal Ln (6907-7047) A8781	11	\$295,300	\$44,295		\$251,005		
	Leameadow Dr (7008-7028) And Knollview Dr (14944-14956) A9298	12	\$149,800	\$22,470		\$127,330		
	Lennox Ln (10545-10615) And Isabella Ln (4611-4611) A3111	13	\$134,300	\$20,145		\$114,155		
	Marbrook Dr (12109-12323) And Madeleine Ci (12104-12136) A8887	r 11	\$290,300	\$43,545		\$246,755		
	Meadow Bluff Ln (2703-2755) And W Camp Wisdom Rd (2400-2400) A6157	8	\$154,900	\$23,235		\$131,665		
	Meadow Dawn Ln (2705-2759) And Meadow Bluff Ln (2706-2756) A6158	8	\$154,200	\$23,130		\$131,070		
	Meadow Dawn Ln (2706-2760) And Meadow Harvest Ln (2705-2759) A6154	8	\$166,300	\$24,945		\$141,355		
	Meadow Gate Ln (2703-2763) And Meadow Isle Ln (2704-2764) A6161	8	\$195,000	\$29,250		\$165,750		
	Meadow Harvest Ln (2706-2760) And Meadow Isle Ln (2709-2763) A6155	8	\$165,600	\$24,840		\$140,760		
	Meadow Stone Ln (2705-2759) And Meadow Gate Ln (2710-2762) A6156	8	\$162,800	\$24,420		\$138,380		
	Midbury Dr (7806-7848) And Northaven Rd (7807-7847) A8756	11	\$129,000	\$19,350		\$109,650		
	Misty Meadow Dr (3403-3523) And Meadowchase Way (17903-17923) A11583	12	\$230,100	\$34,515		\$195,585		

Friday, January 11, 2013

Page 11 of 31

Proposition	Category	Location	CD	Total	FY2013	FY2014	FY2015	FY2016	FY2017
Street and	Transport	tation							
All	ey Reconstr	ruction							
	Overwood (9407-9529	Rd (9406-9536) And Parkford Dr 3) A8357	10	\$241,400	\$36,210		\$205,190		
		e Ln (18627-18851) And w Ln (4007-4131) A10466	12	\$302,500	\$45,375		\$257,125		
	Parkford D (9806-9950	r (9819-9963) And Ridgehaven Dr 0) A8324	10	\$308,400	\$46,260		\$262,140		
	Racine Dr (6506-6658	(6507-6711) And Autumn Woods Trl 3) A6456	5	\$416,900	\$62,535		\$354,365		
	Roundrock (7708-7820	Rd (7707-7823) And Briaridge Rd 0) A9272	12	\$182,000	\$27,300		\$154,700		
	Rustic Valle (7104-7132	ey Dr (7238-7420) And Echo Bluff Dr 2) A9142	12	\$409,600	\$61,440		\$348,160		
	Seedling Li (2311-2519	n (2304-2524) And Old Mill Rd 9) A10364	12	\$353,100	\$52,965		\$300,135		
	Shoreview (8044-8044	Rd (9222-9246) And Deer Trail Dr 4) A11633	10	\$71,200	\$10,680		\$60,520		
	Shoreview (8725-8725	Rd (9506-9748) And Audelia Rd 5) A8400	10	\$368,900	\$55,335		\$313,565		
		ek Rd (14906-15022) And Hillfawn '916) A9248	12	\$147,600	\$22,140		\$125,460		
		ek Rd (15408-15432) And w Ln (7927-7931) A9266	12	\$86,500	\$12,975		\$73,525		
		eek Ln (6001-6037) And Gentle Knoll 030) A9601	12	\$153,600	\$23,040		\$130,560		
	Tophill Ln (7444) A930	(7405-7449) And Lynworth Dr (7408- 02	12	\$165,800	\$24,870		\$140,930		
	Townsley 0	Ct (17203-17215) A9648	12	\$108,000	\$16,200		\$91,800		
	Tree Shado (5901-5923	ow Trl (5902-5942) And Flintshire Ct 3) A10769	12	\$244,900	\$36,735		\$208,165		
	St	ummary for 'Category' = Alley Recons	struction (97 detail records)					
	St	um		\$22,181,100	\$3,327,165	\$	\$18,853,935		

Friday, January 11, 2013

Page 12 of 31

Proposition	Category Location	CD	Total	FY2013	FY2014	FY2015	FY2016	FY2017
Street and	Transportation							
Bri	idge Repair and Modification							
	Houston Street Viaduct		\$12,200,000		\$1,220,000		\$10,980,000	
	Summary for 'Category' = Bridge Repo	air and Mo	odification (1 detail	record)				
	Sum		\$12,200,000		\$1,220,000		\$10,980,000	
Co	mplete Street							
	Bishop from Jefferson to 8th	1	\$3,061,300		\$3,061,300			
	Cedar Springs Ave from Douglas to Oak Lawn	14	\$1,154,100			\$173,115		\$980,985
	Cedar Springs Ave from Douglas to Oak Lawn	2	\$150,000			\$22,500		\$127,500
	Davis Street from Beckley to Hampton	1	\$979,600	\$146,940		\$832,660		
	Grand from R.B. Cullum to Good Latimer	7	\$2,449,000	\$367,350		\$2,081,650		
	Greenville Ave Retail Areas	14	\$820,400			\$123,060		\$697,340
	Greenville from Belmont to Bell and from Alta to Ross	14	\$3,673,500	\$551,025		\$3,122,475		
	Henderson St from US 75 to Ross Ave	2	\$1,312,100			\$196,815		\$1,115,285
	Jefferson Blvd from Crawford to Van Buren	1	\$1,469,400	\$220,410		\$1,248,990		
	Knox from Katy Trail to US 75	14	\$734,700			\$110,205		\$624,495
	Lamar (S) from IH 45 to Hatcher	7	\$4,898,000	\$734,700	\$4,163,300			
	Main St from Good Latimer to Exposition	2	\$734,700		\$734,700			
	Meadowcreek Drive Arapaho to Campbell - pedestrian and traffic calming improvements	12	\$271,800	\$40,770	\$231,030			
	MLK from R.B. Cullum to S.M. Wright	7	\$468,900			\$70,335		\$398,565
	Summary for 'Category' = Complete S	treet (14 c	detail records)					
	Sum		\$22,177,500	\$2,061,195	\$8,190,330	\$7,981,805		\$3,944,170
Ga	teway							
	West Dallas Gateway		\$34,300,000	\$3,430,000	\$1,715,000			\$29,155,000

Friday, January 11, 2013

Page 13 of 31

Proposition	Category Location	CD	Total	FY2013	FY2014	FY2015	FY2016	FY2017
Street and	Transportation							
Ga	ateway							
	Summary for 'Category' = Gateway (1	detail rec	cord)					
	Sum		\$34,300,000	\$3,430,000	\$1,715,000			\$29,155,000
Ini	tergovernmental Partnership							
	Denton Drive Phase 1 (Walnut Hill to Royal)	6	\$5,992,300		\$5,992,300			
	Keller Springs / Preston / Westgrove	12	\$306,100		\$306,100			
	LBJ at Skillman Interchange	10	\$1,714,300				\$1,714,300	
	Mountain Creek Parkway from 2400' southeast of Eagle Ford to Clark Road	3	\$6,701,000			\$6,701,000		
	SOPAC Trail Phase 3 (East Dallas Veloway)	9	\$2,081,700	\$700,000	\$1,381,700			
	Spring Valley Rd from Coit Rd to Goldmark sidewalk and pedestrian improvements	11	\$153,100		\$153,100			
	Summary for 'Category' = Intergovernr	nental Pa	artnership (6 detail ı	records)				
	Sum		\$16,948,500	\$700,000	\$7,833,200	\$6,701,000	\$1,714,300	
Sic	dewalk Improvements							
	Cypress Hills Dr from La Cosa Dr to south of Liberty Hill (east side)	11	\$110,200	\$16,530	\$93,670			
	Denton Dr from Stray Rd to Community Dr (west side only)	6	\$20,000	\$20,000				
	Hughes Lane from Lafayette Way to the alley north of Linden Ln	11	\$137,800	\$20,670	\$117,130			
	Neighborhood Area Sidewalk Improvements in the Vicinity of the Wycliff DART Station	2	\$122,500		\$122,500			
	Sidewalk Improvements Citywide		\$1,500,000	\$600,000	\$450,000	\$450,000		
	Sidewalk Improvements District 12	12	\$7,800		\$7,800			
	Sidewalk Improvements District 2	2	\$75,000	\$75,000				
	Sidewalk Improvements District 4	4	\$288,200	\$144,100	\$144,100			

Friday, January 11, 2013

Page 14 of 31

Proposition	Category Location	CD	Total	FY2013	FY2014	FY2015	FY2016	FY2017
Street and	Transportation							
Sic	dewalk Improvements							
	Summary for 'Category' = Sidew	alk Improveme	ents (8 detail records	s)				
	Sum		\$2,261,500	\$876,300	\$935,200	\$450,000		
Sti	reet Petition							
	Crenshaw Dr from Cushing Dr to Old Seagoville Rd	8	\$857,200	\$128,580		\$728,620		
	Elmdale PI from Polk St to Tyler St	1	\$455,500	\$68,325		\$387,175		
	Fernheath Ln from South Beltline Rd. to E	ead 8	\$1,285,700	\$192,855		\$1,092,845		
	Gardenview Dr from Alto Garden Dr to Lo Garden Av	ma 5	\$1,469,400	\$220,410		\$1,248,990		
	Longhorn Street from Bar X St to Ferguson	n Rd 7	\$832,700	\$124,905				\$707,795
	Michigan Ave from Saner Ave to Hobson	Ave 4	\$446,900	\$67,035		\$379,865		
	Palacios Ave from Ottawa Rd to Canada	Or 6	\$471,400	\$70,710		\$400,690		
	Rockwood St from Jerden Ln to Pembrok	e Ave 1	\$979,600	\$146,940		\$832,660		
	Stevens St from Cayuga Dr to Davilla Ave Davilla Ave from Stevens St to Drake St	and 9	\$673,500	\$101,025		\$572,475		
	Summary for 'Category' = Street	Petition (9 det	ail records)					
	Sum		\$7,471,900	\$1,120,785		\$5,643,320		\$707,795
Sti	reet Reconstruction - Local							
	Aberdeen Ave From Preston Rd To Tulan	e St 13	\$909,100		\$136,365		\$772,735	
	Beall Street from Dolphin to Gifford Street	7	\$365,100		\$54,765		\$310,335	
	Berry Trail from Preston Rd to Copperhill	Dr 11	\$753,300		\$112,995		\$640,305	
	Bismark Dr from E. Ledbetter to 51st	5	\$900,600		\$135,090		\$765,510	
	Brierfield Dr From Brierfield Cir To W Can Wisdom Rd	np 5	\$573,600		\$86,040		\$487,560	

Friday, January 11, 2013

Page 15 of 31

Proposition Category Location	CD	Total	FY2013	FY2014	FY2015 FY2016	FY2017
Street and Transportation						
Street Reconstruction - Local						
Carthage Ln from Chandler Dr to Buckingh Rd (13300 block)	am 10	\$317,600		\$47,640	\$269,960	
Chandler Dr from Carthage Ln to Carthage 12900 to 13100	Ln 10	\$1,095,300		\$164,295	\$931,005	
Dahman Cir from Church Rd to end of pavement	10	\$228,800		\$34,320	\$194,480	
Fern Ave from Godfrey Ave To C F Hawn S Rd	Serv 5	\$127,200		\$19,080	\$108,120	
Five Mile Dr from Frio Dr To Burnside Ave	5	\$213,000		\$31,950	\$181,050	
Gentle River Dr from end of pavement to Hidden Trail Dr	8	\$456,400		\$68,460	\$387,940	
Haas from Marjorie to 51st	5	\$413,800		\$62,070	\$351,730	
Heatherdale from Dove Meadow to Abrams	10	\$693,700		\$104,055	\$589,645	
Highland Hills Dr from Simpson Stuart Rd t Bonnie View Rd	о 8	\$1,257,600		\$188,640	\$1,068,960	
Imperial St from Bertrand Ave To Lagow St	7	\$584,200		\$87,630	\$496,570	
JB Jackson from Grand to MLK	7	\$1,095,300		\$164,295	\$931,005	
Langdon Ave from Thurston Dr to Denton D	Or 2	\$474,000		\$71,100	\$402,900	
Lazy River Dr From Wagon Wheels Trl To Red Bird Ln	E. 5	\$609,400		\$91,410	\$517,990	
Ledbetter Dr (E) from Kolloch Dr To Mayfor Dr	ge 5	\$578,100		\$86,715	\$491,385	
Mayforge Dr from Le Forge Ave To E Ledb Dr	etter 5	\$1,963,900		\$294,585	\$1,669,315	
Mingo Street from Dolphin to Gault	7	\$304,300		\$45,645	\$258,655	
Montie St from Scyene Rd To Junction St	7	\$860,400		\$129,060	\$731,340	
Red Fern Ln From Coit Rd To Blossomhea	th Ln 11	\$601,200		\$90,180	\$511,020	
Reynoldston from Hampton to Heather Gle	n 5	\$1,079,500		\$161,925	\$917,575	

Friday, January 11, 2013

Page 16 of 31

Proposition	Category	Location	CD	Total	FY2013	FY2014	FY2015 FY2016	FY2017
Street and	Transpor	tation						
Str	reet Reconst	truction - Local						
	Rilla Ave f	rom Dasch St To Hillburn Dr	5	\$261,900		\$39,285	\$222,615	
	Rocky Rid Woodacre	ge Rd From E Ledbetter Dr To Dr	5	\$408,100		\$61,215	\$346,885	
	Southview Ln	Ln From Coit Rd To Blossomheath	11	\$481,900		\$72,285	\$409,615	
	Spring Gro	ove from Alpha to Coit	11	\$2,255,500		\$338,325	\$1,917,175	
	Stratton D	r from Calcutta Dr To Penguin Dr	5	\$213,900		\$32,085	\$181,815	
	Superior S	t from Catherine to W. Clarendon	1	\$807,700		\$121,155	\$686,545	
	Sweet Sue Wisdom (E	Ln from Hidden Valley Dr to Camp	8	\$974,800		\$146,220	\$828,580	
	Tacoma fro	om Ann Arbor to Marjorie	5	\$608,500		\$91,275	\$517,225	
	Trails End	from Berry Trl to Arapaho Rd	11	\$1,427,500		\$214,125	\$1,213,375	
	Weeburn f	rom Marsh to Mid Pines	13	\$752,100		\$112,815	\$639,285	
	S	ummary for 'Category' = Street Recor	struction	n - Local (34 detail re	ecords)			
	S	um		\$24,647,300		\$3,697,095	\$20,950,205	
Str	reet Reconsi	truction - Thoroughfare						
	Bonnie Vie	ew from Overton to Springview	4	\$523,300		\$78,495	\$444,805	
	Canada Di Rd	r from Tamerisk St to Westmoreland	3	\$2,075,000		\$311,250	\$1,763,750	
	Canada Di Rd	r from Tamerisk St to Westmoreland	6	\$2,075,000		\$311,250	\$1,763,750	
	Ewing Ave	(S) from Galloway Ave to Genoa Ave	4	\$1,161,000		\$174,150	\$986,850	
	Fordham f	rom Bonnie View to Illinois	4	\$1,521,300		\$228,195	\$1,293,105	
	Hampton F of W. Ledb	Rd (S) from Crow Creek Dr to north petter Dr.	3	\$1,855,900		\$278,385	\$1,577,515	
	Hillcrest R	d from Wester Way to McKamy	12	\$615,800		\$92,370	\$523,430	

Friday, January 11, 2013

Page 17 of 31

Proposition Category Location	CD	Total	FY2013	FY2014	FY2015	FY2016	FY2017
Street and Transportation							
Street Reconstruction - Thoroughfare							
Lindsley from Beacon to Munger	2	\$2,284,000		\$342,600		\$1,941,400	
Maple Ave from 700' south of Mockingbird Ln to Mockingbird Ln	2	\$730,200		\$109,530		\$620,670	
Merit from Park Central to Clodus Fields	11	\$1,052,700		\$157,905		\$894,795	
Munger Blvd (N) from Rieger to Tremont	14	\$1,135,500		\$170,325		\$965,175	
Overton Rd (E) from Biglow to Garrison	4	\$1,510,300		\$226,545		\$1,283,755	
Woodmeadow from La Prada west to the end of divided roadway	9	\$1,703,800		\$255,570		\$1,448,230	
Summary for 'Category' = Street Reco	nstruction	- Thoroughfare (13	detail records)				
Sum		\$18,243,800		\$2,736,570		\$15,507,230	
Street Resurfacing							
5th (E) from Crawford to Denver	1	\$112,700		\$112,700			
Abrams Rd from Mockingbird Ln to Lange Cir	14	\$262,300		\$262,300			
Abrams Rd from Mockingbird Ln to Lange Cir	9	\$262,300		\$262,300			
Aledo Dr from Crest Ridge Dr to Tisinger Ave	9	\$721,700		\$721,700			
Alpha from Peyton to Coit	11	\$786,700	\$786,700				
Ambassador Row from Regal Row to Dividend Drive	6	\$714,600			\$714,600		
Ann Arbor Ave from Bonnie View Rd To Cranfill Dr	5	\$178,100					\$178,100
Ann Arbor Ave from Malden Ln to Strobel Ave	4	\$234,800			\$234,800		
Arboreal Dr from 300' north of NW Highway to Walling Ln	9	\$461,900		\$461,900			
Autumn Woods Trl from W. Red Bird Ln to Highcrest Dr	5	\$352,200					\$352,200
Avondale from Throckmorton to Oak Lawn Ave	14	\$106,900	\$106,900				

Friday, January 11, 2013

Page 18 of 31

Proposition	Category	Location	CD	Total	FY2013	FY2014	FY2015	FY2016	FY2017
Street and	Transpor	tation							
Str	eet Resurfa	acing							
	Barnett Av Ave	ve from Irwindell Blvd to Brooklyndell	1	\$77,600			\$77,600		
	Belgrade /	Ave from Lawnview Ave to Bisbee Dr	7	\$257,000			\$257,000		
	Belknap A	ve from Illinois Ave to Sutter St	4	\$249,200			\$249,200		
	Blossomh	eath Ln from Coit Rd to Kit Ln	11	\$103,000	\$103,000				
	Blyth Dr fr	om Freeport Dr to Shiloh Rd	7	\$310,100					\$310,100
	Bonnie Vi	ew from Springview to Fordham	4	\$316,400			\$316,400		
	Bonnie Vie Trinity For	ew Rd from Cummings St To Great est Way	5	\$271,500					\$271,500
	Bowen St	from McKinney Ave to Turtle Creek	14	\$260,000		\$260,000			
	Bowling B Lazy Rive	rook Dr from Humoresque Dr To r Dr	5	\$121,800					\$121,800
	Briar Cliff pavement	Rd from Riverside Dr to end of	2	\$240,000	\$240,000				
	Briscoe Bl	vd (S) from W. 10th to W. 12th	1	\$184,000				\$184,000	
		e Dr from Spring Valley Rd to end of (14100 block)	11	\$60,100		\$60,100			
	Bruton Rd	from McKim to N Prairie Creek	5	\$348,800		\$348,800			
	Camille Av	ve from Davenport to Cansler	12	\$175,500				\$175,500	
	Camp Wis	dom Rd (W) from Woodwick Dr to	8	\$206,900				\$206,900	
	Campane	lla Dr from Rialto Dr To Tl Blvd	10	\$245,800				\$245,800	
	Canty St (W) from Beckley Ave to Madison Ave	1	\$189,500	\$189,500				
	Caravan T Dr	rl from Singing Hills Dr to Lazy River	5	\$263,400					\$263,400
	Caraway f	rom Latham to Northaven	13	\$304,000				\$304,000	
	Carlisle St	from Sneed St to N. Hall St	14	\$217,600				\$217,600	

Friday, January 11, 2013

Page 19 of 31

Proposition	Category Location	CD	Total	FY2013	FY2014	FY2015	FY2016	FY2017
Street and	Transportation							
Sti	reet Resurfacing							
	Cedar Springs Rd from Inwood Rd to W. Mockingbird Ln	2	\$737,500	\$737,500				
	Channel from Royal to Talisman	13	\$343,700				\$343,700	
	Chaucer PI from Camp Wisdom Rd to Kirnwood Dr	8	\$486,800				\$486,800	
	Churchill Way from Whitley to Preston	11	\$119,300				\$119,300	
	Claremont Dr from Highland Rd to Ferguson Rd	7	\$426,400				\$426,400	
	Clearwater from Boundbrook to Woodbrook	10	\$130,500				\$130,500	
	Clodus Fields Rd from Merit Rd to Coit Rd	11	\$171,100				\$171,100	
	Cole from Harvard to Lee	14	\$664,700	\$664,700				
	Coolglen Dr from Meadowcreek Dr to end of pavement	12	\$105,700				\$105,700	
	Corinth St (S) from Woodbine Ave to 11th St	4	\$243,400				\$243,400	
	Cotillion Dr from Shiloh Rd to Plummer Dr	9	\$389,400		\$389,400			
	Countess from Camelot to end of pavement north of Regent	13	\$381,200		\$381,200			
	Dale Crest Dr from Park Ln to Walnut Hill Ln	6	\$230,300		\$230,300			
	Dale Crest from Walnut Hill to Citation	13	\$70,100		\$70,100			
	Danbury Ln from Abrams Rd to Kelman St	9	\$112,500		\$112,500			
	Deerwood Dr from Library Ln To End of Pavement	5	\$59,600					\$59,600
	Drummond Dr from Drummond Ct north to Ferguson Rd	9	\$285,800	\$285,800				
	Duchess from Royal Club to Marquis	13	\$181,100		\$181,100			
	Dumbarton Dr from Cotillion to Drummond Dr	9	\$202,800	\$202,800				
	Earlport Dr from Roundrock Rd to Winterwood Ln	12	\$73,400		\$73,400			

Friday, January 11, 2013

Page 20 of 31

Proposition	Category	Location	CD	Total	FY2013	FY2014	FY2015	FY2016	FY2017
Street and	Transpor	tation							
Str	eet Resurfa	cing							
	Earlshire fr	om Regent to Royal	13	\$44,100		\$44,100			
	Easton Rd (Zacha Dr)	from Garland Rd to Gus Thomasson	9	\$451,800		\$451,800			
	Easton Rd east of Bor	from Northwest Highway to concrete a Aire Dr	9	\$710,700		\$710,700			
	Edgefield f	rom Clarendon to Illinois	1	\$889,600		\$889,600			
	Edgemere	from Park Lane to Prestonshire	13	\$141,700		\$141,700			
	Eli Ave froi	m Irwindell Blvd to Brooklyndell Ave	1	\$84,000		\$84,000			
		le Dr from Garland Rd to park 1000-1100 blocks)	9	\$115,400		\$115,400			
	Emeraldwo Line Rd	ood Dr from Harvest Glen Dr to Belt	11	\$45,500		\$45,500			
	Empire Ce Heartsill D	ntral St from Harry Hines Blvd to	2	\$374,300		\$374,300			
	Ewing Ave	(S) from IH 35 to Viola	1	\$91,300		\$91,300			
	Ewing from	8th to Comal	1	\$305,500		\$305,500			
	Ferndale R	d from Linkwood to Longmont	10	\$66,700		\$66,700			
	Ferndale R	d from Shoreview to NW Highway	10	\$91,500		\$91,500			
	Ferndale R	d from Walnut Hill Ln to Vistadale Dr	10	\$636,000		\$636,000			
	Flagstaff D pavement	r from Simpson Stuart Rd to end of	8	\$165,000		\$165,000			
	Forest fron	n High Meadow to Josey	13	\$1,277,900		\$1,277,900			
	Forest Ln f Forest Dr	rom Preston Haven Dr to High	11	\$273,800		\$273,800			
	Freeport D	r from Gross Rd to Bluffton Dr	7	\$76,700		\$76,700			
	Gaston Av Brendenwo	e from Loving Ave to 200' west of ood Dr	9	\$307,300	\$307,300				

Friday, January 11, 2013

Page 21 of 31

Proposition	Category	Location	CD	Total	FY2013	FY2014	FY2015	FY2016	FY2017
Street and	Transpor	tation							
Str	reet Resurfa	icing							
	Gaston Av Brendenw	re from Loving to 200' west of ood	14	\$307,300	\$307,300				
	Glen Rega	al Dr from Rialto Dr To Hallum St	10	\$149,700		\$149,700			
	Goldwood	Dr from Polk to Woodspan	8	\$304,300		\$304,300			
	Governor's Central	s Row from Regal Row to Empire	6	\$421,800					\$421,800
	Graham A	ve from Lindsley to Terry St	2	\$176,500		\$176,500			
	Grayport D	Or from Harvest Glen Dr to Woodbriar	11	\$122,200		\$122,200			
	Gretchen I	Ln from Davenport Rd to Peppy PI	12	\$225,900		\$225,900			
	Gross Rd	from Shiloh Rd to La Prada Dr	7	\$171,800		\$171,800			
	Gus Thom Maylee Blv	asson Rd from Materhorn Dr to	9	\$364,100		\$364,100			
	Gus Thom Desdemor	asson Rd from Zacha Dr to na Dr	9	\$401,600			\$401,600		
	Harry Hine Butler Stre	es Blvd from Medical District Drive to eet	2	\$591,500			\$591,500		
	Harwich D	r from Park Ln to Walnut Hill Ln	6	\$230,700			\$230,700		
	Harwich fr	om Walnut Hill to Timberview	13	\$121,700			\$121,700		
	Haskell Av	ve from Lemmon to Ross	14	\$395,500			\$395,500		
	Havenwoo Woodspar	od Dr from Woodshire Dr to n Dr	8	\$273,600			\$273,600		
	Hendersor	n Ave (N) from Richard to Ross	2	\$740,200			\$111,030		\$629,170
	Hillburn Dı	r from Ravehill Ln to Piedmont Dr	4	\$313,000			\$313,000		
	Hillcrest R	d from Northaven to Currin Drive	11	\$164,900			\$164,900		
	Hudspeth	Ave from Biglow St to Cardinal Dr	4	\$387,700			\$387,700		
	Hume Dr f	rom Piedmont Dr to Prichard Ln	4	\$217,400			\$217,400		

Friday, January 11, 2013

Page 22 of 31

Proposition	Category	Location	CD	Total	FY2013	FY2014	FY2015	FY2016	FY2017
Street and	Transpor	tation							
Str	eet Resurfa	cing							
	Humphrey	Dr from Linfield Rd To Seaton Dr	5	\$84,900					\$84,900
	Illinois Ave	from Orial Ave to Michigan Ave	4	\$657,200			\$657,200		
	Inwood Rd Springs	from Forest Park Rd to Cedar	2	\$1,202,400	\$1,202,400				
	Ivywood D	r from Woodspan Dr to Woodshire Dr	8	\$274,100			\$274,100		
	Jefferson (W) from Beckley to Madison	1	\$293,300			\$293,300		
	Jefferson (W) from Rosemont to Hampton	1	\$949,300			\$949,300		
	Jefferson (to Flowers	W) from Walton Walker service road Ave	6	\$1,052,700	\$1,052,700				
	Jefferson E	Blvd (W) from Polk to Rosemont	3	\$836,100			\$836,100		
	Keats Dr fr	rom Poinsettia Dr to Illinois Ave	1	\$238,500			\$238,500		
	Kenwood A	Ave from Sperry St to Frontier Ln	9	\$140,200			\$140,200		
	Kiest Blvd Ave	(E) from S. Lancaster Rd to Kellogg	4	\$1,031,000					\$1,031,000
	Kiest Blvd Service Ro	(W) from Beckley Ave to NB IH 35E	4	\$314,700			\$314,700		
	Kirnwood I	Or from Leigh Ann Dr to Woodspan Dr	8	\$228,800			\$228,800		
	La Cabeza Querida Lr	Dr from Spring Creek Rd To	12	\$122,900					\$122,900
	Lake Placi	d from Reynoldston Ln to Swansee St	5	\$486,800					\$486,800
	Lanewood	Cir from Neering Dr to Jupiter Rd	9	\$236,800					\$236,800
	Lawnview	Ave from Scyene Rd to Fairway Ave	7	\$451,800					\$451,800
	Lazy River Hills Blvd	Dr from Red Bird Ln to University	5	\$672,300					\$672,300
	Leavalley I	Or from Hillwood Ln to Winterwood Ln	12	\$53,200					\$53,200
	Lemmon A Bluffview E	we from W. University Blvd to Blvd	14	\$407,700			\$407,700		

Friday, January 11, 2013

Page 23 of 31

Proposition	Category Location	CD	Total	FY2013	FY2014	FY2015	FY2016	FY2017
Street and	Transportation							
Str	reet Resurfacing							
	Linfield Rd from Seay Dr To Humphrey Dr	5	\$57,700					\$57,700
	Main St from Harwood to Lamar	14	\$730,200				\$730,200	
	Marquis from Norcross to Royal	13	\$227,600					\$227,600
	Marsalis Ave (S) from Elmore Ave to Corning Ave	4	\$992,300	\$992,300				
	Matagorda Dr from Marblehead Dr to Lake Placid Dr	5	\$200,800	\$200,800				
	Mather Ct from Albrook St to S. Randolph Dr	1	\$123,400					\$123,400
	McKinney Ave from Hall to Oak Grove	14	\$246,800				\$246,800	
	McKissick Ln from Algebra Dr to W. Wheatland Rd	5	\$507,300	\$507,300				
	McMillan from Willis to Monticello	14	\$375,600				\$375,600	
	Meandering Way from Birchwood Dr to Spring Valley Rd	11	\$207,400				\$207,400	
	Meandering Way from Spring Valley Rd to Belt Line Rd	11	\$654,300				\$654,300	
	Mercer Cir from Mercer Dr to EOP	9	\$40,900				\$40,900	
	Mercer Dr from Vinewood Dr to Buckner Blvd	9	\$497,500				\$497,500	
	Mercer PI from Mercer Dr to EOP	9	\$46,200				\$46,200	
	Merriman Pkwy from Hyde Park Dr to Sedgewick Dr	10	\$174,300	\$174,300				
	Misty Trl from Golden Creek Rd to Warm Mist Ln	12	\$85,300				\$85,300	
	Mockingbird Ln (E) from Rockaway Dr to Hillgreen Dr	9	\$988,900	\$988,900				
	Mockingbird Ln (W) from Maple to Cedar Springs	14	\$230,300	\$230,300				

Friday, January 11, 2013

Page 24 of 31

Proposition	Category	Location	CD	Total	FY2013	FY2014	FY2015	FY2016	FY2017
Street and	Transpor	tation							
Str	eet Resurfa	cing							
	Mockingbir Springs	d Ln (W) from Maple to Cedar	2	\$691,000	\$691,000				
	Mockingbir	d Ln (W) from Maple to Harry Hines	2	\$1,010,100				\$1,010,100	
	Mockingbir	d Ln (W) from US 183 to Quebec	6	\$1,751,700	\$1,751,700				
	Montclair A Dr	ve from Brooklyn Ave to Clarendon	1	\$165,300				\$165,300	
	Montreal A Brandon S	ve (S) from Clarendon Dr to t	1	\$157,500				\$157,500	
	Mt. Ranier	St from Albrook St to N. Randolph St	1	\$226,800				\$226,800	
	Norcross fr	rom Webb Chapel to Cromwell	13	\$294,500				\$294,500	
	Ocalla Ave Way	from Garland Rd to San Fernando	9	\$88,100				\$88,100	
	Old Ox Rd	from Red Bird Ln to Trade Winds Dr	5	\$196,900					\$196,900
	Olusta Dr f	rom Oklaunion Dr to Murdock Rd	8	\$205,100				\$205,100	
	Olusta Dr f	rom S. Murdeaux Ln to Forsythe Dr	8	\$73,800				\$73,800	
	Park Lane	from Thackery St to Hillcrest Rd	13	\$171,400				\$171,400	
	Park Lane	from Tulane St to Edgemere Rd	13	\$162,600				\$162,600	
	Parkdale D	r from Laverne Ave to Hilltop St	7	\$242,900				\$242,900	
		Lizshire, Sanshire, Danashire, Clayshire, Pegshire	10	\$371,200				\$371,200	
	Patton fron	n Davis to 6th	1	\$190,100	\$190,100				
	Peavy Rd f Northcliff D	rom E. Lake Highlands Dr to	9	\$351,700				\$351,700	
	Pensive fro	om Walnut Hill to Merrell	13	\$327,900				\$327,900	
	Plummer D	or from Strayhorn Dr to Ferguson Rd	9	\$545,200				\$545,200	
	Polk St (S) Valley Land	from Town Creek Drive to Brook e	5	\$49,400				\$49,400	

Friday, January 11, 2013

Page 25 of 31

Proposition	Category	Location	CD	Total	FY2013	FY2014	FY2015	FY2016	FY2017
Street and	Transpor	tation							
Str	eet Resurfa	ucing							
	Polk St (S Valley Lan) from Town Creek Drive to Brook e	4	\$49,400				\$49,400	
	Polk St fro	m Jefferson Blvd to Davis	1	\$237,300				\$237,300	
	Polk St fro	m Jefferson Blvd to Davis St	3	\$237,300				\$237,300	
	Prestonsh	ire from Tulane to Edgemere	13	\$162,800				\$162,800	
	Racine Dr	from Kirnwood to Cleardale	8	\$150,400				\$150,400	
	Ravehill L	n from Waycross Dr to Prichard Ln	4	\$382,900				\$382,900	
	Red Bird L Harbor Dri	.n (W) from S Polk Street to Bar ve	5	\$765,000				\$765,000	
	Regent fro	m Webb Chapel to Countess	13	\$239,500				\$239,500	
	Rialto Dr f	rom Glen Regal Dr to Bunche Dr	10	\$73,000				\$73,000	
	Roanoke /	Ave from Huron Dr to Mohawk Dr	2	\$53,800				\$53,800	
	Rolling Vis Glen Dr	sta Dr from Woodbriar Dr to Harvest	11	\$168,900				\$168,900	
	Ross Ave	from N. Field St to Crockette St	14	\$441,000				\$441,000	
	Royal Club	o from Merrell to Regent	13	\$270,400				\$270,400	
	Royal Cres	st Dr from W Ricks Cir to Preston Rd	11	\$263,400					\$263,400
	Royal Ln f	rom Marsh Lane to Cox Lane	13	\$391,100					\$391,100
	Rupley Ln	from Sunland St to Jupiter Rd	9	\$153,600					\$153,600
	Rustown [Or from Oates Dr to Inadale Ave	7	\$170,400					\$170,400
	Sandra Ly Dr	nn Dr from Dunaway Dr to Mandalay	9	\$265,100					\$265,100
	Saner Ave Marsalis A	e (E) from Michigan Ave to S.	4	\$135,600	\$135,600				
	Santa Cla	ra Dr from Lakeland Dr to Ocalla Ave	9	\$242,400					\$242,400

Friday, January 11, 2013

Page 26 of 31

Proposition	Category	Location	CD	Total	FY2013	FY2014	FY2015	FY2016	FY2017
Street and	Transpor	tation							
Str	eet Resurfa	ucing							
	Sebring D	r from Tioga St to Soft Wind Dr	8	\$176,500					\$176,500
	Selecman	Dr from La Sobrina Dr to Foxworth Dr	12	\$37,000					\$37,000
	Serenade Wheels Tr	Ln from Singing Hills Dr to Wagon	5	\$201,300					\$201,300
	Shady Ber	nd from Midway to Haydale	13	\$205,900					\$205,900
	Shiloh Rd	from Blyth Dr to Lockhart Ave	7	\$348,400					\$348,400
	Shiloh Rd	from Oates Dr to Larry Dr	7	\$177,900					\$177,900
	Silverton f	rom Dennis to Caraway	13	\$124,600					\$124,600
	Silvery Mo Silvery Mo	on Dr from Singing Hills Dr To on Cir	5	\$128,400					\$128,400
	Sondra Dr	from Hillside Dr to Wendover Rd	9	\$234,200					\$234,200
	Southwell Dr	Rd from Harry Hines Blvd to Denton	6	\$62,600					\$62,600
	Spring Gle Glen Dr	n Dr from Willow Glen Dr To Cedar	5	\$104,400					\$104,400
	Squaw Va Crested B	lley from End of Pavement to utte Dr	12	\$124,700					\$124,700
	St. August Crest Driv	ine Rd (N) from Briggs Street to Alta	5	\$126,600	\$126,600				
	St. August Oak Gate	ine Rd (N) from Musgrave Drive to Lane	5	\$123,400	\$123,400				
	Stefani Dr	from Thackery St to Hillcrest Rd	13	\$128,500					\$128,500
	Strayhorn Plummer I	Dr from Barnes Bridge Rd to Dr	9	\$193,700					\$193,700
	Sunnyvale	from Kiest to Ann Arbor	4	\$626,800					\$626,800
	Thackery f	rom Waggoner to Royal	13	\$358,800					\$358,800
	Tibbs St fr	om Royal Ln to W Ricks Cir	11	\$206,900					\$206,900

Friday, January 11, 2013

Page 27 of 31

Proposition	Category	Location	CD	Total	FY2013	FY2014	FY2015	FY2016	FY2017
Street and	Transpor	tation							
Str	eet Resurfa	cing							
	Timberviev	w from Pensive to Webb Chapel	13	\$294,800					\$294,800
	Tisinger A	ve from Aledo Dr to Estacado Dr	9	\$149,200					\$149,200
	Tomlinson Way	St from Graystone Dr to Meandering	12	\$98,200					\$98,200
	Tulane St	from Prestonshire Ln to Lupton Dr	13	\$51,100					\$51,100
	Tumbling (Alta Mesa	Creek Trl from Leaning Oaks St to Dr	8	\$152,100					\$152,100
	Underwoo	d St from Kilburn Ave To Modree Ave	5	\$34,200					\$34,200
	Velasco A	ve from Abrams Rd to Pearson Dr	9	\$233,200					\$233,200
	Walmsley Ave	Ave from Montclair Ave to Willomet	6	\$222,200					\$222,200
	Walnut Hil to Webb C	I Ln from 500' west of Dale Crest Dr hapel	13	\$345,000					\$345,000
	Walnut Hil to Webb C	I Ln from 500' west of Dale Crest Dr hapel	6	\$345,000					\$345,000
	Waterview	Rd from Buckner Blvd to dead end	9	\$166,000					\$166,000
	West Shor Lake Ave	e Dr from Tokalon Dr to Meadow	9	\$273,300					\$273,300
	Western S Rd	t from Sunnyside Ave to Cockrell Hill	1	\$103,000					\$103,000
	White Ros End Dr	e Trl from end of pavement to Trails	11	\$100,100					\$100,100
	Wild Oak [Or from Highland Rd to Stonycreek Dr	7	\$140,000					\$140,000
	Wilton Ave	from Ravinia Dr to Hampton Rd	1	\$428,900					\$428,900
	Windy Rid Downs Dr	ge Dr from Meadowcreek Dr to Arbor	12	\$137,000					\$137,000
	Wofford D	r from James St to Elmira St	7	\$179,900					\$179,900

Friday, January 11, 2013

Page 28 of 31

Proposition Category Location	CD	Total	FY2013	FY2014	FY2015	FY2016	FY2017
Street and Transportation							
Street Resurfacing							
Wonderland Trl from Northaven Rd to Peter Pan Dr	13	\$269,200					\$269,200
Woodshire Dr from Kirnwood Dr to Clearwood Dr	8	\$304,300					\$304,300
Summary for 'Category' = Street Resu	rfacing (2	07 detail records)					
Sum		\$62,207,200	\$12,298,900	\$11,283,800	\$9,398,130	\$13,920,100	\$15,306,270
Target Neighborhood							
Adams (N) from Davis to 9th	1	\$826,500	\$123,975		\$702,525		
Arizona from Saner to Kiest	4	\$1,714,300	\$257,145		\$1,457,155		
Gooch St from S Lancaster Rd To Tracy Rd Block	8	\$1,285,700	\$192,855		\$1,092,845		
Hendricks from Denley to Moore	4	\$551,000	\$82,650		\$468,350		
Holly Hill from Phoenix to Pineland	13	\$857,200	\$128,580		\$728,620		
Hughes Lane from Churchill Way to Lafayette Way	11	\$814,300	\$122,145		\$692,155		
Madison (N) from 7th to 9th	1	\$1,040,800	\$156,120		\$884,680		
McVey from Beckley to Marsalis	4	\$1,347,000	\$202,050		\$1,144,950		
Mican Dr from Schofield Dr to end of pavement	6	\$497,000	\$74,550		\$422,450		
Phoenix from Fair Oaks to Holly Hill	13	\$857,200	\$128,580		\$728,620		
Yancy St from Carbondale St to Saipan St	4	\$500,800	\$75,120		\$425,680		
Summary for 'Category' = Target Neig	hborhood	(11 detail records))				
Sum		\$10,291,800	\$1,543,770		\$8,748,030		
Thoroughfare							
Highland Road from Ferguson to north of the entrance to Primrose at Highland (1500' to NE)	7	\$1,224,500	\$183,675			\$1,040,825	

Friday, January 11, 2013

Page 29 of 31

Proposition Category Location	CD	Total	FY2013	FY2014	FY2015	FY2016	FY2017
Street and Transportation							
Thoroughfare							
Red Bird Area Street Improvements	5	\$533,600			\$80,040		\$453,560
Red Bird Area Street Improvements	8	\$1,454,200			\$218,130		\$1,236,070
Summary for 'Category' = Thoroughfa	are (3 detai	il records)					
Sum		\$3,212,300	\$183,675		\$298,170	\$1,040,825	\$1,689,630
Trails							
Bachman Lake Trail	6	\$1,600,000		\$240,000		\$1,360,000	
Elmwood Parkway pedestrian connection to Kiest Park	1	\$896,300		\$134,445		\$761,855	
Flag Pole Hill Trail from Goforth to the future Park facility at the Jules Muchart Army Reserve Building	10	\$1,200,000		\$180,000		\$1,020,000	
Lake Highlands Trail from the White Rock Creek Trail to Skillman	10	\$1,600,000		\$240,000		\$1,360,000	
Northaven Trail Extension	13	\$1,710,600		\$256,590		\$1,454,010	
Runyon Creek Greenbelt Trail (Glendale Park Loop Trail from Wagon Wheels Trl. and Lazy River Dr. south along Ricketts Br. onto University Dr.)	5	\$612,300		\$91,845		\$520,455	
Runyon Creek Greenbelt Trail (Glendale Park Loop Trail from Wagon Wheels Trl. and Lazy River Dr. south along Ricketts Br. onto University Dr.)	8	\$3,061,300		\$459,195		\$2,602,105	
Trail from Timberglen Park to Barry Barker Par	k 12	\$2,081,700		\$312,255		\$1,769,445	
Trinity River Trail from Sylvan to Moore Park		\$6,418,400	\$962,760		\$5,455,640		
Trinity Strand Phase 2 from IH 35 at Oak Lawn to DART's Inwood Station	2	\$3,358,500		\$503,775		\$2,854,725	
Summary for 'Category' = Trails (10 o	letail recor	ds)					
Sum		\$22,539,100	\$962,760	\$2,418,105	\$5,455,640	\$13,702,595	

Friday, January 11, 2013

Page 30 of 31

Proposition Category Location	CD	Total	FY2013	FY2014	FY2015	FY2016	FY2017
Street and Transportation							
Summary for 'Proposition' = Street and Transportation (425)	5 detail records)						
Sum		\$260,625,000	\$26,796,000	\$40,029,300	\$65,181,580	\$77,815,255	\$50,802,865
Grand Total		\$642,000,000	\$36,788,625	\$151,741,525	\$291,772,030	101,052,210	\$60,645,610

Friday, January 11, 2013

Page 31 of 31

Bond Sales by Council District

C D	Proposition	Category	Location	FYTotal	FY2013	FY2014	FY2015	FY2016	FY2017
Coun	cil District C	'W							
E	conomic Dev	elopment and I	Housing						
	Economic L	Development and I	Housing						
	Econom	nic Development Dema	and Driven Projects	\$20,000,000		\$9,250,000	\$4,500,000	\$6,250,000	
	Housing	Demand Driven Proje	ects	\$20,000,000	\$4,000,000	\$6,000,000	\$3,000,000	\$7,000,000	
	UNT Tra	ansit Oriented Develop	oment	\$5,000,000	\$750,000	\$2,000,000		\$2,250,000	
	Canyon	Boulevard		\$10,000,000	\$1,500,000	\$2,500,000		\$6,000,000	
			Summa	ry for 'Category' = Ed	conomic Develop	ment and Housing	(4 detail records)		
			Sum	\$55,000,000	\$6,250,000	\$19,750,000	\$7,500,000	\$21,500,000	
		Summary for	'Proposition' = Econom	ic Development and	Housing (4 detail	records)			
		Sum		\$55,000,000	\$6,250,000	\$19,750,000	\$7,500,000	\$21,500,000	
Fl	ood Protecti	on and Storm I	Orainage						
	Flood and S	Storm Drainage							
	Levee D Station)	rainage System - Sun	mp A (Able Pump	\$91,700,000		\$91,700,000			
	Mill Cre	ek, Peaks Branch and	State Thomas	\$218,600,000			\$218,600,000		
			Summa	ry for 'Category' = Fl	ood and Storm D	rainage (2 detail re	ecords)		
			Sum	\$310,300,000		\$91,700,000	\$218,600,000		
		Summary for	'Proposition' = Flood P	rotection and Storm L	Drainage (2 detail	records)			
		Sum		\$310,300,000		\$91,700,000	\$218,600,000		

Street and Transportation

Friday, January 11, 2013

Page 1 of 51

CD	Proposition	Category	Location	FYTotal	FY2013	FY2014	FY2015	FY2016	FY2017
Counc	cil District CW	V							
	Bridge Repair	r and Modification	!						
	Houston S	Street Viaduct		\$12,200,000		\$1,220,000		\$10,980,000	
			Summar	y for 'Category' = Bi	ridge Repair and	l Modification (1 de	etail record)		
			Sum	\$12,200,000		\$1,220,000		\$10,980,000	
	Gateway								
	West Dalla	as Gateway		\$34,300,000	\$3,430,000	\$1,715,000			\$29,155,000
			Summar	y for 'Category' = G	ateway (1 detail	record)			
			Sum	\$34,300,000	\$3,430,000	\$1,715,000			\$29,155,000
	Sidewalk Imp	rovements							
	Sidewalk I	mprovements Citywide)	\$1,500,000	\$600,000	\$450,000	\$450,000		
			Summar	y for 'Category' = Si	idewalk Improve	ments (1 detail rec	eord)		
			Sum	\$1,500,000	\$600,000	\$450,000	\$450,000		
	Trails								
	Trinity Riv	er Trail from Sylvan to	Moore Park	\$6,418,400	\$962,760		\$5,455,640		
			Summar	y for 'Category' = Ti	rails (1 detail rec	ord)			
			Sum	\$6,418,400	\$962,760		\$5,455,640		
		Summary for 'Pro	oposition' = Street ar	nd Transportation (4	detail records)				
		Sum		\$54,418,400	\$4,992,760	\$3,385,000	\$5,905,640	\$10,980,000	\$29,155,000
Summa	ary for $'CD' = (10 \text{ a})$	letail records)							
Sum				\$419,718,400	\$11,2 <i>4</i> 2,760	\$114,835,000	\$232,005,640	\$32,480,000	\$29,155,000

Friday, January 11, 2013

Page 2 of 51

) Pr	roposition	Category	Location	FYTotal	FY2013	FY2014	FY2015	FY2016	FY2017
uncil D	istrict	1							
Flood	Protectio	n and Storm D	Drainage						
Er	osion Cont	rol	_						
	Clarendor	า 3435		\$111,200				\$16,680	\$94,520
	Martin We	eiss Park Site 3 - Ped	destrian Bridge	\$34,900				\$5,235	\$29,665
	Martin We	eiss Park Site 1 - Pav	vilion	\$68,600				\$10,290	\$58,310
			Summary t	or 'Category' = En	osion Control (3	detail records)			
			Sum	\$214,700				\$32,205	\$182,495
		Summary for '	Proposition' = Flood Prote	ection and Storm D	Orainage (3 detail	records)			
		Sum		\$2 <i>14,700</i>				\$32,205	\$182,495
Street	and Tran	sportation							
Al	ley Petition	ı							
		veen Mt. Nebo Street Royal Street to Mt. Ra	t and Mt. Shasta Street anier Street	\$251,000	\$37,650		\$213,350		
		veen Bishop Avenue nes Street to Wickfor		\$171,400	\$25,710		\$145,690		
			Summary t	or 'Category' = All	ey Petition (2 de	tail records)			
			Sum	\$422,400	\$63,360		\$359,040		
Co	omplete Str	eet							
	Bishop fro	om Jefferson to 8th		\$3,061,300		\$3,061,300			
	Jefferson	Blvd from Crawford	to Van Buren	\$1,469,400	\$220,410		\$1,248,990		
	Davis Stre	eet from Beckley to H	lampton	\$979,600	\$146,940		\$832,660		
			Summary f	or 'Category' = Co	mplete Street (3	detail records)			
			Sum	\$5,510,300	\$367,350	\$3,061,300	\$2,081,650		
Sti	reet Petition	n							

Friday, January 11, 2013

Page 3 of 51

CD	Proposition	Category	Location	FYTotal	FY2013	FY2014	FY2015	FY2016	FY2017
Counc	cil District	1							
	Rockwoo	d St from Jerden Ln	to Pembroke Ave	\$979,600	\$146,940		\$832,660		
	Elmdale l	PI from Polk St to Tyl	er St	\$455,500	\$68,325		\$387,175		
			Summary	for 'Category' = Stre	eet Petition (2 det	ail records)			
			Sum	\$1,435,100	\$215,265		\$1,219,835		
	Street Recon.	struction - Local							
	Superior	St from Catherine to	W. Clarendon	\$807,700		\$121,155		\$686,545	
			Summary	for 'Category' = Stre	eet Reconstruction	n - Local (1 detail	record)		
			Sum	\$807,700		\$121,155		\$686,545	
	Street Resurf	acing							
	Barnett A	ve from Irwindell Blv	d to Brooklyndell Ave	\$77,600			\$77,600		
	Jefferson	(W) from Beckley to	Madison	\$293,300			\$293,300		
	Edgefield	from Clarendon to II	linois	\$889,600		\$889,600			
	5th (E) fro	om Crawford to Denv	rer	\$112,700		\$112,700			
	Montreal	Ave (S) from Clarence	don Dr to Brandon St	\$157,500				\$157,500	
	Montclair	Ave from Brooklyn A	ve to Clarendon Dr	\$165,300				\$165,300	
	Western	St from Sunnyside A	ve to Cockrell Hill Rd	\$103,000					\$103,000
	Patton fro	om Davis to 6th		\$190,100	\$190,100				
	Wilton Av	e from Ravinia Dr to	Hampton Rd	\$428,900					\$428,900
	Eli Ave fr	om Irwindell Blvd to I	Brooklyndell Ave	\$84,000		\$84,000			
	Mt. Ranie	er St from Albrook St	to N. Randolph St	\$226,800				\$226,800	
	Polk St fr	om Jefferson Blvd to	Davis	\$237,300				\$237,300	
	Briscoe E	Blvd (S) from W. 10th	to W. 12th	\$184,000				\$184,000	
	Mather C	t from Albrook St to S	S. Randolph Dr	\$123,400					\$123,400

Friday, January 11, 2013

Page 4 of 51

CD	Propositio	on Category	Location	FYTotal	FY2013	FY2014	FY2015	FY2016	FY2017
Counc	cil District	1							
	Ewing	Ave (S) from IH 35	to Viola	\$91,300		\$91,300			
	Ewing	from 8th to Comal		\$305,500		\$305,500			
	Keats	Dr from Poinsettia D	Or to Illinois Ave	\$238,500			\$238,500		
	Jeffer	son (W) from Rosem	nont to Hampton	\$949,300			\$949,300		
	Canty	St (W) from Beckley	/ Ave to Madison Ave	\$189,500	\$189,500				
			Summary	y for 'Category' = St	reet Resurfacing	(19 detail records)			
			Sum	\$5,047,600	\$379,600	\$1,483,100	\$1,558,700	\$970,900	\$655,300
	Target Ne	ighborhood							
	Madis	on (N) from 7th to 9t	th	\$1,040,800	\$156,120		\$884,680		
	Adam	s (N) from Davis to 9	9th	\$826,500	\$123,975		\$702,525		
			Summary	y for 'Category' = Ta	rget Neighborho	od (2 detail records	s)		
			Sum	\$1,867,300	\$280,095		\$1,587,205		
	Trails								
	Elmwo Park	ood Parkway pedesti	rian connection to Kiest	\$896,300		\$134,445		\$761,855	
			Summary	y for 'Category' = Tr	ails (1 detail reco	rd)			
			Sum	\$896,300		<i>\$134,445</i>		\$761,855	
		Summary	for 'Proposition' = Street an	nd Transportation (30	detail records)				
		Sum		\$15,986,700	\$1,305,670	\$4,800,000	\$6,806,430	\$2,419,300	\$655,300
	ary for $'CD' = 1$	(33 detail records)						_	
Sum				\$16,201,400	\$1,305,670	\$4,800,000	\$6,806,430	\$2,451,505	\$837,795

Friday, January 11, 2013

Page 5 of 51

CD	Proposition	Category	Location	FYTotal	FY2013	FY2014	FY2015	FY2016	FY2017
Counc	cil District	2							
Fl	and Protection	on and Storm I)roinogo						
1.1			71 amage						
	Erosion Con	trol							
	Cedar S _l	orings 5910		\$185,100				\$27,765	\$157,335
			Summary	for 'Category' = Er	osion Control (1 a	letail record)			
			Sum	\$185,100				\$27,765	\$157,335
	Flood and Si	torm Drainage							
	Mocking	bird Ln from Maple Av	e to Forest Park Blvd	\$2,300,000	\$2,300,000				
			Summary	for 'Category' = Flo	ood and Storm Dra	ainage (1 detail red	cord)		
			Sum	\$2,300,000	\$2,300,000				
		Summary for '	Proposition' = Flood Pro	tection and Storm L	Orainage (2 detail	records)			
		Sum		\$2,485,100	\$2,300,000			\$27,765	\$157,335
St	reet and Tra	nsportation							
	Complete Str	reet							
	Main St f	from Good Latimer to	Exposition	\$734,700		\$734,700			
	Henders	on St from US 75 to F	Ross Ave	\$1,312,100			\$196,815		\$1,115,285
	Cedar S _l	orings Ave from Doug	las to Oak Lawn	\$150,000			\$22,500		\$127,500
			Summary	for 'Category' = Co	omplete Street (3 c	detail records)			
			Sum	\$2,196,800		\$734,700	\$219,315		\$1,242,785
	Sidewalk Im	provements							
	Neighbo Vicinity o	rhood Area Sidewalk of the Wycliff DART St	Improvements in the ation	\$122,500		\$122,500			
	Sidewalk	Improvements Distri	ct 2	\$75,000	\$75,000				
			Summary	for 'Category' = Si	dewalk Improvem	ents (2 detail recor	ds)		
			Sum	\$197,500	\$75,000	\$122,500			

Friday, January 11, 2013

Page 6 of 51

CD	Proposition	Category	Location	FYTotal	FY2013	FY2014	FY2015	FY2016	FY2017
Counc	cil District	2							
	Street Recor	nstruction - Local							
	Langdor	n Ave from Thurston D	Or to Denton Dr	\$474,000		\$71,100		\$402,900	
	-			for 'Category' = S	treet Reconstructio	n - Local (1 detail r	ecord)		
			Sum	\$474,000		\$71,100		\$402,900	
	Street Recor	nstruction - Thoro	oughfare						
	Lindsley	from Beacon to Mun	ger	\$2,284,000		\$342,600		\$1,941,400	
	Maple A Mocking	we from 700' south of bird Ln	Mockingbird Ln to	\$730,200		\$109,530		\$620,670	
			Summary	for 'Category' = S	treet Reconstructio	n - Thoroughfare (2	2 detail records)		
			Sum	\$3,014,200		\$452,130		\$2,562,070	
	Street Resur	facing							
	Harry Hi Street	ines Blvd from Medica	al District Drive to Butler	\$591,500			\$591,500		
	Graham	Ave from Lindsley to	Terry St	\$176,500		\$176,500			
	Inwood	Rd from Forest Park F	Rd to Cedar Springs	\$1,202,400	\$1,202,400				
	Empire Dr	Central St from Harry	Hines Blvd to Heartsill	\$374,300		\$374,300			
	Cedar S Ln	Springs Rd from Inwoo	d Rd to W. Mockingbird	\$737,500	\$737,500				
	Briar Cli	ff Rd from Riverside D	Or to end of pavement	\$240,000	\$240,000				
	Mocking	gbird Ln (W) from Map	le to Cedar Springs	\$691,000	\$691,000				
	Henders	son Ave (N) from Rich	ard to Ross	\$740,200			\$111,030		\$629,170
	Roanok	e Ave from Huron Dr t	o Mohawk Dr	\$53,800				\$53,800	
	Mocking	gbird Ln (W) from Map	le to Harry Hines	\$1,010,100				\$1,010,100	
			Summary	for 'Category' = S	treet Resurfacing (10 detail records)			
			Sum	\$5,817,300	\$2,870,900	\$550,800	\$702,530	\$1,063,900	\$629,170

Friday, January 11, 2013

Page 7 of 51

CD	Proposition	Category	Location	FYTotal	FY2013	FY2014	FY2015	FY2016	FY2017
Coun	cil District	2							
	Trails								
		and Phase 2 from II	H 35 at Oak Lawn to	\$3,358,500		\$503,775		\$2,854,725	
			Summary	for 'Category' = Tr	ails (1 detail reco	ord)			
			Sum	\$3,358,500		\$503,775		\$2,854,725	
		Summary for	'Proposition' = Street an	d Transportation (19	9 detail records)				
		Sum		\$15,058,300	\$2,945,900	\$2,435,005	\$921,845	\$6,883,595	\$1,871,955
Summ	ary for 'CD' = 2 (21	detail records)							
Sum				\$17,543,400	\$5,245,900	\$2,435,005	\$921,845	\$6,911,360	\$2,029,290

Friday, January 11, 2013

Page 8 of 51

CD	Propositio	on Category	Location	FYTotal	FY2013	FY2014	FY2015	FY2016	FY2017
Coun	cil District	3							
Fl	ood Protec	tion and Storm I	Drainage						
	Erosion C	ontrol							
	Deep	Hill Circle 2671, 2675, 2	679, 2683	\$553,500				\$83,025	\$470,475
	Kiesth	nill Drive 3431		\$222,400				\$33,360	\$189,040
	Hamp	ton Road (S) 3817		\$228,500				\$34,275	\$194,225
	Colora	ado (W) 705		\$77,700				\$11,655	\$66,045
	Blue F	Ridge 3721		\$123,500				\$18,525	\$104,975
			Summary	for 'Category' = Ero	sion Control (5 de	etail records)			
			Sum	\$1,205,600				\$180,840	\$1,024,760
	Flood and	Storm Drainage							
	Bahar	ma Drive Relief System		\$577,000	\$86,550		\$490,450		
			Summary	for 'Category' = Floo	od and Storm Dra	ainage (1 detail rec	cord)		
			Sum	\$577,000	\$86,550		\$490,450		
		Summary for '	Proposition' = Flood Pro	tection and Storm Di	rainage (6 detail ı	records)			
		Sum		\$1,782,600	\$86,550		\$490,450	\$180,840	\$1,024,760
St	reet and T	ransportation							
	Intergover	nmental Partnershi	p						
		tain Creek Parkway from Ford to Clark Road	2400' southeast of	\$6,701,000			\$6,701,000		
			Summary	for 'Category' = Inte	ergovernmental P	artnership (1 detai	l record)		
			Sum	\$6,701,000			\$6,701,000		
	Street Rec	onstruction - Thoro	ughfare						
		oton Rd (S) from Crow Cretter Dr.	reek Dr to north of W.	\$1,855,900		\$278,385		\$1,577,515	

Friday, January 11, 2013

Page 9 of 51

CD	Proposition	Category	Location	FYTotal	FY2013	FY2014	FY2015	FY2016	FY2017
Counc	cil District	3							
	Canada [Or from Tamerisk St t	to Westmoreland Rd	\$2,075,000		\$311,250		\$1,763,750	
			Summary	for 'Category' = Stre	eet Reconstructio	n - Thoroughfare	(2 detail records)		
			Sum	\$3,930,900		\$589,635		\$3,341,265	
	Street Resurf	acing							
	Jefferson	Blvd (W) from Polk	to Rosemont	\$836,100			\$836,100		
	Polk St fr	om Jefferson Blvd to	Davis St	\$237,300				\$237,300	
			Summary	for 'Category' = Stre	eet Resurfacing (2	2 detail records)			
			Sum	\$1,073,400			\$836,100	\$237,300	
		Summary for	'Proposition' = Street and	d Transportation (5 d	etail records)				
		Sum		\$11,705,300		\$589,635	\$7,537,100	\$3,578,565	
Summa	ary for $'CD' = 3 (11)$	1 detail records)							
Sum				\$13,487,900	\$86,550	\$589,635	\$8,027,550	\$3,759,405	\$1,024,760

Friday, January 11, 2013

Page 10 of 51

CD	Proposi	tion	Category	Location	FYTotal	FY2013	FY2014	FY2015	FY2016	FY2017
Coun	cil District		4							
Fl	ood Prote	ectio	n and Storm D	Prainage						
	Erosion	Cont	rol							
	Five	e Mile	Pkwy W. 922		\$222,400				\$33,360	\$189,040
	Gle	en Oaks	s 816		\$137,100				\$20,565	\$116,535
	Cav	vender	445		\$73,100				\$10,965	\$62,135
				Summary fo	or 'Category' = Erd	osion Control (3 de	etail records)			
				Sum	\$432,600				\$64,890	\$367,710
			Summary for '	Proposition' = Flood Prote	ction and Storm D	rainage (3 detail r	records)			
			Sum		\$432,600				\$64,890	\$367,710
St	reet and	Tran	sportation							
	Alley Pe	etition								
	Hol			Maryland Ave from south to Dallas Power	\$85,700	\$12,855		\$72,845		
				Summary fo	or 'Category' = Alle	ey Petition (1 deta	nil record)			
				Sum	\$85,700	\$12,855		\$72,845		
	Alley Re	const	ruction							
		x Hill Lr 31) A63	n (5949-5977) and W 858	/. Red Bird (1007-	\$115,600	\$17,340		\$98,260		
				Summary fo	or 'Category' = Alle	ey Reconstruction	(1 detail record)			
				Sum	\$115,600	\$17,340		\$98,260		
	Sidewali	k Imp	rovements							
	Sid	lewalk	Improvements Distric	ct 4	\$288,200	\$144,100	\$144,100			
				Summary fo	or 'Category' = Sic	lewalk Improveme	ents (1 detail record)		
				Sum	\$288,200	\$144,100	<i>\$144,100</i>			

Friday, January 11, 2013

Page 11 of 51

CD .	Proposition	Category	Location	FYTotal	FY2013	FY2014	FY2015	FY2016	FY2017
ounc	eil District	4							
	Street Petitio	on							
	Michigar	n Ave from Saner Ave	to Hobson Ave	\$446,900	\$67,035		\$379,865		
			Summary	for 'Category' = Str	eet Petition (1 det	tail record)			
			Sum	\$446,900	\$67,035		\$379,865		
	Street Recon	struction - Thoro	ughfare						
	Ewing A	ve (S) from Galloway	Ave to Genoa Ave	\$1,161,000		\$174,150		\$986,850	
	Overton	Rd (E) from Biglow to	Garrison	\$1,510,300		\$226,545		\$1,283,755	
	Bonnie \	/iew from Overton to S	Springview	\$523,300		\$78,495		\$444,805	
	Fordham	n from Bonnie View to	Illinois	\$1,521,300		\$228,195		\$1,293,105	
			Summary	for 'Category' = Str	eet Reconstructio	n - Thoroughfare (4	4 detail records)		
			Sum	\$4,715,900		\$707,385		\$4,008,515	
	Street Resur	facing							
	Polk St (Lane	(S) from Town Creek D	Orive to Brook Valley	\$49,400				\$49,400	
	Hudspet	h Ave from Biglow St	to Cardinal Dr	\$387,700			\$387,700		
	Hillburn	Dr from Ravehill Ln to	Piedmont Dr	\$313,000			\$313,000		
	Sunnyva	ale from Kiest to Ann A	Arbor	\$626,800					\$626,800
	Marsalis	Ave (S) from Elmore	Ave to Corning Ave	\$992,300	\$992,300				
	Kiest Blv Service	vd (W) from Beckley A Rd	ve to NB IH 35E	\$314,700			\$314,700		
	Illinois A	ve from Orial Ave to M	/lichigan Ave	\$657,200			\$657,200		
	Ravehill	Ln from Waycross Dr	to Prichard Ln	\$382,900				\$382,900	
	Bonnie \	/iew from Springview	to Fordham	\$316,400			\$316,400		
	Belknap	Ave from Illinois Ave	to Sutter St	\$249,200			\$249,200		

Friday, January 11, 2013

Page 12 of 51

CD	Proposition	Category	Location	FYTotal	FY2013	FY2014	FY2015	FY2016	FY2017
Counc	cil District	4							
	Hume Dr	from Piedmont Dr to	Prichard Ln	\$217,400			\$217,400		
	Saner Av	e (E) from Michigan	Ave to S. Marsalis Ave	\$135,600	\$135,600				
	Kiest Blv	d (E) from S. Lancas	ter Rd to Kellogg Ave	\$1,031,000					\$1,031,000
	Ann Arbo	r Ave from Malden L	n to Strobel Ave	\$234,800			\$234,800		
	Corinth S	t (S) from Woodbine	Ave to 11th St	\$243,400				\$243,400	
			Summary	for 'Category' = St	treet Resurfacing (15 detail records)			
			Sum	\$6,151,800	\$1,127,900		\$2,690,400	\$675,700	\$1,657,800
	Target Neigh	borhood							
	Arizona f	rom Saner to Kiest		\$1,714,300	\$257,145		\$1,457,155		
	Yancy St	from Carbondale St	to Saipan St	\$500,800	\$75,120		\$425,680		
	McVey fro	om Beckley to Marsa	alis	\$1,347,000	\$202,050		\$1,144,950		
	Hendrick	s from Denley to Mo	ore	\$551,000	\$82,650		\$468,350		
			Summary	for 'Category' = Ta	arget Neighborhoo	d (4 detail records	;)		
			Sum	\$4,113,100	\$616,965		\$3,496,135		
		Summary for	'Proposition' = Street and	Transportation (27	7 detail records)				
		Sum		\$15,917,200	\$1,986,195	\$851,485	\$6,737,505	\$4,684,215	\$1,657,800
Summ	ary for $'CD' = 4$ (30)	detail records)							
Sum				\$16,349,800	\$1,986,195	\$851,485	\$6,737,505	\$4,749,105	\$2,025,510

Friday, January 11, 2013

Page 13 of 51

CD	Propositi	ion Category	Location	FYTotal	FY2013	FY2014	FY2015	FY2016	FY2017
Counc	cil District	5							
Fl	ood Prote	ction and Storm I	Drainage						
	Erosion (Control							
	Cara	cas 5410 and 5416		\$171,400				\$25,710	\$145,690
	Glen	dale Park Site 1 - Pavilior	1	\$68,600				\$10,290	\$58,310
	Glen	dale Park Site 3 - S. of fo	otbridge	\$34,300				\$5,145	\$29,155
	Kilda	re 4927		\$85,700				\$12,855	\$72,845
	Rose	emont Rd. 7322		\$114,300				\$17,145	\$97,155
	Twin	Falls Park Trail		\$257,100				\$38,565	\$218,535
	Glen	dale Park Site 4 - N. of fo	otbridge	\$34,300				\$5,145	\$29,155
			Summary	for 'Category' = Erc	osion Control (7 de	etail records)			
			Sum	\$765,700				\$114,855	\$650,845
		Summary for '	Proposition' = Flood Prot	ection and Storm D	rainage (7 detail re	ecords)			
		Sum		\$765,700				\$114,855	\$650,845
St	reet and T	Cransportation							
	Alley Rec	onstruction							
		ne Dr (6507-6711) And A 6-6658) A6456	utumn Woods Trl	\$416,900	\$62,535		\$354,365		
			Summary	for 'Category' = Alle	ey Reconstruction	(1 detail record)			
			Sum	\$416,900	\$62,535		\$354,365		
	Street Per	tition							
	Gard Av	lenview Dr from Alto Gard	len Dr to Loma Garden	\$1,469,400	\$220,410		\$1,248,990		
			Summary	for 'Category' = Str	eet Petition (1 deta	ail record)			
			Sum	\$1,469,400	\$220,410		\$1,248,990		

Friday, January 11, 2013

Page 14 of 51

CD	Proposition	Category	Location	FYTotal	FY2013	FY2014	FY2015	FY2016	FY2017
Counci	il District	5							
	Street Recon	struction - Local							
	Tacoma	from Ann Arbor to Ma	arjorie	\$608,500		\$91,275		\$517,225	
	Stratton I	Dr from Calcutta Dr T	o Penguin Dr	\$213,900		\$32,085		\$181,815	
	Rocky Ri Dr	dge Rd From E Ledb	etter Dr To Woodacre	\$408,100		\$61,215		\$346,885	
	Rilla Ave	from Dasch St To Hi	illburn Dr	\$261,900		\$39,285		\$222,615	
	Mayforge	Dr from Le Forge Av	ve To E Ledbetter Dr	\$1,963,900		\$294,585		\$1,669,315	
	Lazy Rive Bird Ln	er Dr From Wagon W	/heels Trl To E. Red	\$609,400		\$91,410		\$517,990	
	Haas from	m Marjorie to 51st		\$413,800		\$62,070		\$351,730	
	Five Mile	Dr from Frio Dr To B	Burnside Ave	\$213,000		\$31,950		\$181,050	
	Brierfield Rd	Dr From Brierfield C	ir To W Camp Wisdom	\$573,600		\$86,040		\$487,560	
	Reynolds	ston from Hampton to	Heather Glen	\$1,079,500		\$161,925		\$917,575	
	Bismark	Dr from E. Ledbetter	to 51st	\$900,600		\$135,090		\$765,510	
	Fern Ave	from Godfrey Ave To	o C F Hawn Serv Rd	\$127,200		\$19,080		\$108,120	
	Ledbette	r Dr (E) from Kolloch	Dr To Mayforge Dr	\$578,100		\$86,715		\$491,385	
			Summary	for 'Category' = Str	eet Reconstruction	n - Local (13 detai	l records)		
			Sum	\$7,951,500		\$1,192,725		\$6,758,775	
	Street Resurf	facing							
	Matagoro	da Dr from Marblehea	ad Dr to Lake Placid Dr	\$200,800	\$200,800				
	Bonnie V Forest W		ngs St To Great Trinity	\$271,500					\$271,500
	St. Augus Gate Lan	stine Rd (N) from Mu ne	sgrave Drive to Oak	\$123,400	\$123,400				
	Ann Arbo	or Ave from Bonnie V	iew Rd To Cranfill Dr	\$178,100					\$178,100

Friday, January 11, 2013

Page 15 of 51

D	Proposition	Category	Location	FYTotal	FY2013	FY2014	FY2015	FY2016	FY2017
unci	il District	5							
	Caravan	Trl from Singing Hills	Dr to Lazy River Dr	\$263,400					\$263,400
	Deerwoo	d Dr from Library Ln	To End of Pavement	\$59,600					\$59,600
	Humphre	y Dr from Linfield Rd	To Seaton Dr	\$84,900					\$84,900
	Lake Pla	cid from Reynoldston	Ln to Swansee St	\$486,800					\$486,800
	Polk St (Lane	S) from Town Creek I	Orive to Brook Valley	\$49,400				\$49,400	
	Lazy Rive Blvd	er Dr from Red Bird L	n to University Hills	\$672,300					\$672,300
	Autumn \ Dr	Woods Trl from W. Re	ed Bird Ln to Highcrest	\$352,200					\$352,200
	Bruton R	d from McKim to N P	rairie Creek	\$348,800		\$348,800			
	Bowling I River Dr	Brook Dr from Humor	esque Dr To Lazy	\$121,800					\$121,800
	McKissic	k Ln from Algebra Dr	to W. Wheatland Rd	\$507,300	\$507,300				
	Old Ox R	d from Red Bird Ln to	Trade Winds Dr	\$196,900					\$196,900
	Serenade Trl	e Ln from Singing Hill	s Dr to Wagon Wheels	\$201,300					\$201,300
	Silvery M Moon Cir	loon Dr from Singing	Hills Dr To Silvery	\$128,400					\$128,400
	Spring G Dr	len Dr from Willow G	en Dr To Cedar Glen	\$104,400					\$104,400
	Underwo	od St from Kilburn Av	re To Modree Ave	\$34,200					\$34,200
	Red Bird Drive	Ln (W) from S Polk S	Street to Bar Harbor	\$765,000				\$765,000	
	St. Augus Drive	stine Rd (N) from Briç	ggs Street to Alta Crest	\$126,600	\$126,600				
	Linfield R	Rd from Seay Dr To H	umphrey Dr	\$57,700					\$57,700
			Summary f	for 'Category' = Str	eet Resurfacing (22 detail records)			
			Sum	\$5,334,800	\$958,100	\$348,800		\$814,400	\$3,213,500

Friday, January 11, 2013

Page 16 of 51

CD	Proposition	Category	Location	FYTotal	FY2013	FY2014	FY2015	FY2016	FY2017
Coun	cil District	5							
	Thoroughfar	e							
	Red Bird	Area Street Improver	ments	\$533,600			\$80,040		\$453,560
			Summary	for 'Category' = TI	noroughfare (1 de	etail record)			
			Sum	\$533,600			\$80,040		\$453,560
	Trails								
	Trail from	Creek Greenbelt Trail n Wagon Wheels Trl. ng Ricketts Br. onto U		\$612,300		\$91,845		\$520,455	
			Summary	for 'Category' = Tr	ails (1 detail reco	ord)			
			Sum	\$612,300		\$91,845		\$520,455	
		Summary for '	Proposition' = Street and	Transportation (3	9 detail records)				
		Sum		\$16,318,500	\$1,241,045	\$1,633,370	\$1,683,395	\$8,093,630	\$3,667,060
Summ	ary for 'CD' = 5 (46	6 detail records)							
Sum				\$17,084,200	\$1,241,045	\$1,633,370	\$1,683,395	\$8,208,485	\$4,317,905

Friday, January 11, 2013

Page 17 of 51

CD	Proposition	Category	Location	FYTotal	FY2013	FY2014	FY2015	FY2016
Counc	cil District	6						
St	reet and Trai	nsportation						
	Alley Petition	ı						
		ween Manana Drive a	and Park Lane from	\$391,800	\$58,770		\$333,030	
			Summary i	for 'Category' = Alle	y Petition (1 deta	ail record)		
			Sum	\$391,800	\$58,770		\$333,030	
	Intergovernn	nental Partnershi	p					
	Denton D	Prive Phase 1 (Walnu	t Hill to Royal)	\$5,992,300		\$5,992,300		
			Summary	for 'Category' = Inte	rgovernmental P	Partnership (1 detail	record)	
			Sum	\$5,992,300		\$5,992,300		
	Sidewalk Imp	provements						
	Denton D only)	or from Stray Rd to Co	ommunity Dr (west side	\$20,000	\$20,000			
			Summary	for 'Category' = Side	ewalk Improveme	ents (1 detail record	d)	
			Sum	\$20,000	\$20,000			
	Street Petitio	n						
	Palacios	Ave from Ottawa Rd	to Canada Dr	\$471,400	\$70,710		\$400,690	
			Summary	for 'Category' = Stre	eet Petition (1 de	tail record)		
			Sum	\$471,400	\$70,710		\$400,690	
	Street Recon.	struction - Thoro	ughfare					
	Canada I	Or from Tamerisk St t	o Westmoreland Rd	\$2,075,000		\$311,250		\$1,763,750
			Summary	for 'Category' = Stre	eet Reconstructio	on - Thoroughfare (1	1 detail record)	
			Sum	\$2,075,000		\$311,250	•	\$1,763,750

Street Resurfacing

FY2017

Friday, January 11, 2013

Page 18 of 51

CD	Proposi	ition	Category	Location	FYTotal	FY2013	FY2014	FY2015	FY2016	FY2017
Counc	cil Distric	t	6							
	Da	ale Crest	Dr from Park Ln to	Walnut Hill Ln	\$230,300		\$230,300			
	Am	nbassad	or Row from Regal	Row to Dividend Drive	\$714,600			\$714,600		
		fferson (owers Av		lker service road to	\$1,052,700	\$1,052,700				
	На	rwich D	r from Park Ln to W	alnut Hill Ln	\$230,700			\$230,700		
	Мо	ockingbir	d Ln (W) from US 1	83 to Quebec	\$1,751,700	\$1,751,700				
	Wa	almsley i	Ave from Montclair	Ave to Willomet Ave	\$222,200					\$222,200
	Go	overnor's	Row from Regal R	ow to Empire Central	\$421,800					\$421,800
	So	uthwell	Rd from Harry Hine	s Blvd to Denton Dr	\$62,600					\$62,600
		alnut Hill ebb Cha	Ln from 500' west pel	of Dale Crest Dr to	\$345,000					\$345,000
				Summary	for 'Category' = St	reet Resurfacing	(9 detail records)			
				Sum	\$5,031,600	\$2,804,400	\$230,300	\$945,300		\$1,051,600
	Target l	Neighb	orhood							
	Mid	can Dr fi	rom Schofield Dr to	end of pavement	\$497,000	\$74,550		\$422,450		
				Summary	for 'Category' = Ta	rget Neighborhod	od (1 detail record)			
				Sum	\$497,000	\$74,550		\$422,450		
	Trails									
	Ва	ichman l	_ake Trail		\$1,600,000		\$240,000		\$1,360,000	
				Summary	for 'Category' = Tr	ails (1 detail reco	rd)			
				Sum	\$1,600,000		\$240,000		\$1,360,000	
			Summary for '	Proposition' = Street and	Transportation (16	6 detail records)				
			Sum		\$16,079,100	\$3,028,430	\$6,773,850	\$2,101,470	\$3,123,750	\$1,051,600
Summa	ary for 'CD' =	= 6 (16	detail records)							
Sum					\$16,079,100	\$3,028,430	\$6,773,850	\$2,101,470	\$3,123,750	\$1,051,600

Friday, January 11, 2013

Page 19 of 51

CD	Proposition	Category	Location	FYTotal	FY2013	FY2014	FY2015	FY2016	FY2017
Counc	cil District	7							
Flo	ood Protecti	on and Storm I	Drainage						
	Erosion Cor	ıtrol							
	Wild Oa	k 2488		\$148,300				\$22,245	\$126,055
			Summar	y for 'Category' = En	osion Control (1 d	detail record)			
			Sum	\$148,300				\$22,245	\$126,055
		Summary for '	Proposition' = Flood Pr	rotection and Storm D	Prainage (1 detail	record)			
		Sum		\$148,300				\$22,245	\$126,055
St	reet and Tra	nsportation							
	Complete St	reet							
	MLK fro	m R.B. Cullum to S.M.	Wright	\$468,900			\$70,335		\$398,565
	Grand fr	om R.B. Cullum to Go	od Latimer	\$2,449,000	\$367,350		\$2,081,650		
	Lamar (S) from IH 45 to Hatch	er	\$4,898,000	\$734,700	\$4,163,300			
			Summar	y for 'Category' = Co	mplete Street (3	detail records)			
			Sum	\$7,815,900	\$1,102,050	\$4,163,300	\$2,151,985		\$398,565
	Street Petiti	on							
	Longhor	n Street from Bar X St	t to Ferguson Rd	\$832,700	\$124,905				\$707,795
			Summar	y for 'Category' = St	reet Petition (1 de	etail record)			
			Sum	\$832,700	\$124,905				\$707,795
	Street Recor	nstruction - Local							
	Beall St	reet from Dolphin to G	ifford Street	\$365,100		\$54,765		\$310,335	
	Mingo S	treet from Dolphin to 0	Gault	\$304,300		\$45,645		\$258,655	
	Imperial	St from Bertrand Ave	To Lagow St	\$584,200		\$87,630		\$496,570	
	JB Jack	son from Grand to ML	K	\$1,095,300		\$164,295		\$931,005	

Friday, January 11, 2013

Page 20 of 51

)	Proposition	Category	Location	FYTotal	FY2013	FY2014	FY2015	FY2016	FY2017
unc	eil District	7							
	Montie S	t from Scyene Rd To	Junction St	\$860,400		\$129,060		\$731,340	
			Summary	v for 'Category' = Stre	eet Reconstructio	n - Local (5 detail r	ecords)		
			Sum	\$3,209,300		\$481,395		\$2,727,905	
	Street Resurf	facing							
	Shiloh Ro	d from Oates Dr to La	arry Dr	\$177,900					\$177,900
	Shiloh Ro	d from Blyth Dr to Loc	ckhart Ave	\$348,400					\$348,400
	Wild Oak	Dr from Highland Ro	I to Stonycreek Dr	\$140,000					\$140,000
	Belgrade	Ave from Lawnview	Ave to Bisbee Dr	\$257,000			\$257,000		
	Blyth Dr f	from Freeport Dr to S	hiloh Rd	\$310,100					\$310,100
	Wofford I	Dr from James St to E	Elmira St	\$179,900					\$179,900
	Claremor	nt Dr from Highland R	Rd to Ferguson Rd	\$426,400				\$426,400	
	Rustown	Dr from Oates Dr to	Inadale Ave	\$170,400					\$170,400
	Parkdale	Dr from Laverne Ave	e to Hilltop St	\$242,900				\$242,900	
	Gross Ro	d from Shiloh Rd to La	a Prada Dr	\$171,800		\$171,800			
	Freeport	Dr from Gross Rd to	Bluffton Dr	\$76,700		\$76,700			
	Lawnviev	w Ave from Scyene R	d to Fairway Ave	\$451,800					\$451,800
			Summary	for 'Category' = Stre	eet Resurfacing (12 detail records)			
			Sum	\$2,953,300		\$248,500	\$257,000	\$669,300	\$1,778,500
	Thoroughfar	e							
		Road from Fergusor to Primrose at Highla		\$1,224,500	\$183,675			\$1,040,825	
			Summary	for 'Category' = The	oroughfare (1 det	ail record)			
			Sum	\$1,224,500	\$183,675			\$1,040,825	

Friday, January 11, 2013

Page 21 of 51

CD	Proposition	Category	Location	FYTotal	FY2013	FY2014	FY2015	FY2016	FY2017
Counc	cil District	7							
		Summary for	'Proposition' = Street and	Transportation (22	2 detail records)				
		Sum		\$16,035,700	\$1,410,630	\$4,893,195	\$2,408,985	\$4,438,030	\$2,884,860
Summa	ary for $'CD' = 7(23)$	detail records)							
Sum				\$16,184,000	\$1,410,630	\$4,893,195	\$2,408,985	\$4,460,275	\$3,010,915

Friday, January 11, 2013

Page 22 of 51

CD	Propo	sition	Category	Location	FYTotal	FY2013	FY2014	FY2015	FY2016	FY2017
Coun	cil Distri	ict	8							
F	lood Pro	otectio	on and Storm D	Drainage						
	Erosio	on Cont	trol							
	Е	Blackstor	ne 2729		\$91,400				\$13,710	\$77,690
	E	Blackstor	ne 2745		\$220,500				\$33,075	\$187,425
	E	Bainbridg	je 2733		\$91,400				\$13,710	\$77,690
	E	Blackstor	ne 2709		\$114,300				\$17,145	\$97,155
				Summary fo	or 'Category' = Ero	sion Control (4 de	tail records)			
				Sum	\$517,600				\$77,640	\$439,960
			Summary for '	Proposition' = Flood Prote	ection and Storm Dr	rainage (4 detail re	ecords)			
			Sum		\$517,600				\$77,640	\$439,960
St	treet and	d Trai	nsportation							
	Alley I	Petition	ı							
			Drive, Castle Hills Dr d Dr Loud Dr.	rive & Lovingood Dr	\$226,500	\$33,975		\$192,525		
				Summary fo	or 'Category' = Alle	y Petition (1 detai	il record)			
				Sum	\$226,500	\$33,975		\$192,525		
	Alley I	Recons	truction							
			Harvest Ln (2706-276 -2763) A6155	60) And Meadow Isle	\$165,600	\$24,840		\$140,760		
			Stone Ln (2705-2759 -2762) A6156) And Meadow Gate	\$162,800	\$24,420		\$138,380		
		Kirnwood 7769) A6	l Dr (306-426) And Ry 542	vanridge Dr (7729-	\$157,700	\$23,655		\$134,045		
			Dawn Ln (2706-2760 -2759) A6154) And Meadow Harvest	\$166,300	\$24,945		\$141,355		

Friday, January 11, 2013

Page 23 of 51

CD	Proposition	Category	Location	FYTotal	FY2013	FY2014	FY2015	FY2016	FY2017
Counc	eil District	8							
		Dawn Ln (2705-275 56) A6158	9) And Meadow Bluff Ln	\$154,200	\$23,130		\$131,070		
		ght Rd (7204-7260) 46) A6160	And Pecan Ridge Dr	\$316,100	\$47,415		\$268,685		
	lvywood [A6501	Or (807-955) And Ha	avenwood Dr (806-948)	\$263,700	\$39,555		\$224,145		
		Bluff Ln (2703-2755) -2400) A6157) And W Camp Wisdom	\$154,900	\$23,235		\$131,665		
	Meadow (2704-276) And Meadow Isle Ln	\$195,000	\$29,250		\$165,750		
			Summary t	for 'Category' = Alle	ey Reconstruction	(9 detail records)			
			Sum	\$1,736,300	\$260,445		\$1,475,855		
	Street Petitio	n							
	Crenshav	v Dr from Cushing D	r to Old Seagoville Rd	\$857,200	\$128,580		\$728,620		
	Fernheath	n Ln from South Bel	tline Rd. to Dead End	\$1,285,700	\$192,855		\$1,092,845		
			Summary t	for 'Category' = Str	eet Petition (2 deta	ail records)			
			Sum	\$2,142,900	\$321,435		\$1,821,465		
	Street Recons	struction - Local	!						
	Gentle Ri Trail Dr	ver Dr from end of p	pavement to Hidden	\$456,400		\$68,460		\$387,940	
	Sweet Su Wisdom (e Ln from Hidden V E) Rd	alley Dr to Camp	\$974,800		\$146,220		\$828,580	
	Highland View Rd	Hills Dr from Simps	on Stuart Rd to Bonnie	\$1,257,600		\$188,640		\$1,068,960	
			Summary t	for 'Category' = Str	eet Reconstructior	n - Local (3 detail r	records)		
			Sum	\$2,688,800		\$403,320		\$2,285,480	
	Street Resurf	acing							
	Goldwood	d Dr from Polk to Wo	oodspan	\$304,300		\$304,300			

Friday, January 11, 2013

Page 24 of 51

C D	Proposition	Category	Location	FYTotal	FY2013	FY2014	FY2015	FY2016	FY2017
ounc	il District	8							
	Tumbling Mesa Dr	Creek Trl from Lear	ning Oaks St to Alta	\$152,100					\$152,100
	Kirnwood	Dr from Leigh Ann [Or to Woodspan Dr	\$228,800			\$228,800		
	Racine Dr	from Kirnwood to C	Cleardale	\$150,400				\$150,400	
	Olusta Dr	from Oklaunion Dr t	to Murdock Rd	\$205,100				\$205,100	
	Olusta Dr	from S. Murdeaux L	n to Forsythe Dr	\$73,800				\$73,800	
	Havenwoo	od Dr from Woodshi	re Dr to Woodspan Dr	\$273,600			\$273,600		
	Woodshire	e Dr from Kirnwood	Dr to Clearwood Dr	\$304,300					\$304,300
	Camp Wis	sdom Rd (W) from V	Voodwick Dr to Polk St	\$206,900				\$206,900	
	Chaucer F	PI from Camp Wisdo	om Rd to Kirnwood Dr	\$486,800				\$486,800	
	Sebring D	r from Tioga St to S	oft Wind Dr	\$176,500					\$176,500
	Ivywood E	Or from Woodspan D	Or to Woodshire Dr	\$274,100			\$274,100		
	Flagstaff I pavement	Or from Simpson Stu	uart Rd to end of	\$165,000		\$165,000			
			Summary	for 'Category' = St	reet Resurfacing (13 detail records)			
			Sum	\$3,001,700		\$469,300	\$776,500	\$1,123,000	\$632,900
	Target Neigh	borhood							
	Gooch St	from S Lancaster R	d To Tracy Rd Block	\$1,285,700	\$192,855		\$1,092,845		
			Summary	for 'Category' = Ta	arget Neighborhoo	d (1 detail record)			
			Sum	\$1,285,700	\$192,855		\$1,092,845		
	Thoroughfare	2							
	Red Bird	Area Street Improve	ments	\$1,454,200			\$218,130		\$1,236,070
			Summary	for 'Category' = Th	noroughfare (1 det	ail record)			
			Sum	\$1,454,200			\$218,130		\$1,236,070
	Trails								

Friday, January 11, 2013

Page 25 of 51

CD	Proposition	Category	Location	FYTotal	FY2013	FY2014	FY2015	FY2016	FY2017
Counc	cil District	8							
	Trail from	Creek Greenbelt Trai Wagon Wheels Trl. ng Ricketts Br. onto	,	\$3,061,300		\$459,195		\$2,602,105	
			Summary	for 'Category' = Tra	ails (1 detail reco	ord)			
			Sum	\$3,061,300		\$459,195		\$2,602,105	
		Summary for	'Proposition' = Street and	d Transportation (31	detail records)				
		Sum		\$15,597,400	\$808,710	\$1,331,815	\$5,577,320	\$6,010,585	\$1,868,970
Summ	ary for $'CD' = 8 (35)$	detail records)							
Sum				\$16,115,000	\$808,710	\$1,331,815	\$5,577,320	\$6,088,225	\$2,308,930

Friday, January 11, 2013

Page 26 of 51

CD	Proposition	Category	Location	FYTotal	FY2013	FY2014	FY2015	FY2016	FY2017
Counc	cil District	9							
Fle	ood Protection	on and Storm D	rainage						
	Erosion Con	etrol							
	Kiltartan	1511		\$177,900				\$26,685	\$151,215
	Healey 2	2116 and Kingsman 98	869	\$137,100				\$20,565	\$116,535
	Lyre Lan	e 6909 and Chantilly	Court 6916	\$68,600				\$10,290	\$58,310
	Mercede	es 6607, 6615, 6621		\$114,300				\$17,145	\$97,155
	Sperry S	t. 3220		\$84,000				\$12,600	\$71,400
		Creek Circle 6121, 61 27,6139,6141	23,	\$434,200				\$65,130	\$369,070
	Sunland	Street 11825		\$45,700				\$6,855	\$38,845
	Tamarao	ck 1745, 1739, 1751		\$308,500	\$46,275	\$262,225			
	Tranquill	a Dr. 1251		\$109,700				\$16,455	\$93,245
	Twin Cre	eek 9726		\$123,500				\$18,525	\$104,975
	Springwa	ater 9204, 9210, 9216		\$297,100				\$44,565	\$252,535
	Beechm	ont Dr. 2507		\$54,800				\$8,220	\$46,580
	Dixon Br	anch at Easton Road		\$182,800				\$27,420	\$155,380
			Summary	for 'Category' = Erd	osion Control (13	detail records)			
			Sum	\$2,138,200	\$46,275	\$262,225		\$274,455	\$1,555,245
		Summary for 'l	Proposition' = Flood Pro	tection and Storm D	rainage (13 deta	nil records)			
		Sum		\$2,138,200	\$46,275	\$262,225		\$274,455	\$1,555,245
Stı	reet and Tra	nsportation							
	Intergovernn	nental Partnershi	p						
		Trail Phase 3 (East Da		\$2,081,700	\$700,000	\$1,381,700			

Friday, January 11, 2013

Page 27 of 51

CD	Propos	sition	Category	Location	FYTotal	FY2013	FY2014	FY2015	FY2016	FY2017
Counc	cil Distric	et	9							
				Summary fo	or 'Category' = Inte	ergovernmental F	Partnership (1 detail	l record)		
				Sum	\$2,081,700	\$700,000	\$1,381,700			
	Street 1	Petition	ı							
			t from Cayuga Dr to e from Stevens St to		\$673,500	\$101,025		\$572,475		
				Summary fo	or 'Category' = Str	eet Petition (1 de	tail record)			
				Sum	\$673,500	\$101,025		\$572,475		
	Street 1	Recons	truction - Thoro	ughfare						
		oodmea/ vided roa	dow from La Prada adway	west to the end of	\$1,703,800		\$255,570		\$1,448,230	
				Summary fo	or 'Category' = Str	eet Reconstructio	on - Thoroughfare (1 detail record)		
				Sum	\$1,703,800		\$255,570		\$1,448,230	
	Street 1	Resurfa	icing							
	G	us Thom	asson Rd from Zacl	ha Dr to Desdemona Dr	\$401,600			\$401,600		
		aston Av rendenw	ve from Loving Ave t ood Dr	to 200' west of	\$307,300	\$307,300				
	М	ercer PI	from Mercer Dr to E	OP	\$46,200				\$46,200	
	Ve	elasco A	ve from Abrams Rd	to Pearson Dr	\$233,200					\$233,200
	Da	anbury L	n from Abrams Rd t	o Kelman St	\$112,500		\$112,500			
	Al	ledo Dr f	rom Crest Ridge Dr	to Tisinger Ave	\$721,700		\$721,700			
		rboreal D alling Lr	or from 300' north of	NW Highway to	\$461,900		\$461,900			
	М	ercer Dr	from Vinewood Dr t	o Buckner Blvd	\$497,500				\$497,500	
	М	ockingbi	rd Ln (E) from Rock	away Dr to Hillgreen Dr	\$988,900	\$988,900				
	Di Ro		d Dr from Drummon	d Ct north to Ferguson	\$285,800	\$285,800				

Friday, January 11, 2013

Page 28 of 51

Council	West Shor	<i>9</i> re Dr from Tokalon D	Or to Mandou Lake Ass						
	Easton Ro	re Dr from Tokalon D	Or to Mandow Lake Arra						
			i to ivieadow Lake AVe	\$273,300					\$273,300
	0. 50		hway to concrete east	\$710,700		\$710,700			
	Ocalla Ave	e from Garland Rd to	San Fernando Way	\$88,100				\$88,100	
	Tisinger A	ve from Aledo Dr to	Estacado Dr	\$149,200					\$149,200
	Easton Ro (Zacha Dr	I from Garland Rd to)	Gus Thomasson	\$451,800		\$451,800			
	Cotillion D	r from Shiloh Rd to I	Plummer Dr	\$389,400		\$389,400			
	Emerald Is (1000-110	sle Dr from Garland 0 blocks)	Rd to park entrance	\$115,400		\$115,400			
	Gus Thom Blvd	nasson Rd from Mate	erhorn Dr to Maylee	\$364,100		\$364,100			
	Sondra Dr	from Hillside Dr to V	Vendover Rd	\$234,200					\$234,200
	Sandra Ly	nn Dr from Dunaway	/ Dr to Mandalay Dr	\$265,100					\$265,100
	Abrams R	d from Mockingbird I	Ln to Lange Cir	\$262,300		\$262,300			
	Peavy Rd	from E. Lake Highla	nds Dr to Northcliff Dr	\$351,700				\$351,700	
	Santa Cla	ra Dr from Lakeland	Dr to Ocalla Ave	\$242,400					\$242,400
	Waterview	Rd from Buckner B	lvd to dead end	\$166,000					\$166,000
	Plummer [Or from Strayhorn Dr	to Ferguson Rd	\$545,200				\$545,200	
	Rupley Ln	from Sunland St to	Jupiter Rd	\$153,600					\$153,600
	Kenwood .	Ave from Sperry St t	o Frontier Ln	\$140,200			\$140,200		
	Lanewood	Cir from Neering Di	to Jupiter Rd	\$236,800					\$236,800
	Strayhorn	Dr from Barnes Brid	ge Rd to Plummer Dr	\$193,700					\$193,700
	Dumbarto	n Dr from Cotillion to	Drummond Dr	\$202,800	\$202,800				
	Mercer Cir	r from Mercer Dr to E	EOP	\$40,900				\$40,900	

Friday, January 11, 2013

Page 29 of 51

CD	Proposition	Category	Location	FYTotal	FY2013	FY2014	FY2015	FY2016	FY2017
Coun	cil District	9							
			Summary fo	or 'Category' = S	treet Resurfacing	(31 detail records)			
			Sum	\$9,633,500	\$1,784,800	\$3,589,800	\$541,800	\$1,569,600	\$2,147,500
		Summary for	'Proposition' = Street and	Transportation (3	4 detail records)				
		Sum		\$14,092,500	\$2,585,825	\$5,227,070	\$1,114,275	\$3,017,830	\$2,147,500
Summ	ary for 'CD' = 9 (47	detail records)							
Sum				\$16,230,700	\$2,632,100	\$5,489,295	\$1,114,275	\$3,292,285	\$3,702,745

Friday, January 11, 2013

Page 30 of 51

CD	Proposition	Category	Location	FYTotal	FY2013	FY2014	FY2015	FY2016	FY2017
Counc	il District	10							
Flo	od Protectio	on and Storm I	Orainage						
	Erosion Con	trol							
		st 9730 (Audelia Bra am of Whitehurst)	nch - W. Bank	\$444,800				\$66,720	\$378,080
		1601 (Audelia Brand am of Audelia Bridge		\$617,700				\$92,655	\$525,045
		st 9727 (Jackson Bra of Whitehurst Br)	anch - E. Bank	\$345,900				\$51,885	\$294,015
	Greenville	e Avenue 9320/Vista	View 8915	\$197,700				\$29,655	\$168,045
	Green Oa	aks Circle 9032		\$137,100				\$20,565	\$116,535
		ne 9750 (Jackson Br am of Royal Bridge)	anch - E. Bank	\$259,400				\$38,910	\$220,490
	Harry Mo	ss Park Site 1 - S. of	f pedestrian bridge	\$68,600				\$10,290	\$58,310
	Skillman	8109		\$163,400				\$24,510	\$138,890
	Abrams F	Road Bridge - hike &	bike trail	\$48,000				\$7,200	\$40,800
	Church R	oad 9233		\$160,000				\$24,000	\$136,000
		7920 (Jackson Brandam of Skillman Br)	ch - E. Bank	\$518,900				\$77,835	\$441,065
	Rocky Br	anch @ Middle Dow	ns Sites 1, 2, 3, 4	\$666,300				\$99,945	\$566,355
	Langdale	Circle 8668 and 865	56	\$285,600				\$42,840	\$242,760
	Fair Oaks	Crossing 8201		\$114,300				\$17,145	\$97,155
	Lanett Ci	rcle N. 10741		\$142,800				\$21,420	\$121,380
	Fair Oaks	Crossing 8849		\$285,600				\$42,840	\$242,760
			Summary	for 'Category' = Ero	sion Control (16 d	letail records)			
			Sum	\$4,456,100				\$668,415	\$3,787,685

Friday, January 11, 2013

Page 31 of 51

CD	Propositi	on Category	Location	FYTotal	FY2013	FY2014	FY2015	FY2016	FY2017
Counc	ril District	10							
		Summary for	r 'Proposition' = Flood Prote	ection and Storm Dr	ainage (16 detail :	records)			
		Sum	·	\$4,456,100	3 ,	,		\$668,415	\$3,787,685
St	reet and T	ransportation							
	Alley Peti	tion							
		southwest and parallel st Trail to Nimrod Trail	to Shoreview Road from	\$189,800	\$28,470		\$161,330		
			Summary f	or 'Category' = Alle	y Petition (1 detai	il record)			
			Sum	\$189,800	\$28,470		\$161,330		
	Alley Reco	onstruction							
		eview Rd (9506-9748) A) A8400	And Audelia Rd (8725-	\$368,900	\$55,335		\$313,565		
		wood Rd (9406-9536) A) A8357	and Parkford Dr (9407-	\$241,400	\$36,210		\$205,190		
		ick Dr (8805-9031) And) A8409	Fenchurch Rd (8904-	\$218,000	\$32,700		\$185,300		
		ord Dr (9819-9963) And) A8324	d Ridgehaven Dr (9806-	\$308,400	\$46,260		\$262,140		
		eview Rd (9222-9246) A) A11633	and Deer Trail Dr (8044-	\$71,200	\$10,680		\$60,520		
	Buxh A838		anshire Dr (9408-9636)	\$310,400	\$46,560		\$263,840		
		ill Dr (9406-9734) And S) A8390	Shady Dale Ln (9607-	\$244,500	\$36,675		\$207,825		
		terton Dr (10206-10432)1-10201) A8448) And Walnut Hill Ln	\$302,100	\$45,315		\$256,785		
		well Rd (9707-9747) And) A8384	d Lanshire Dr (9718-	\$85,700	\$12,855		\$72,845		
		e Ln (10111-10171) And) A8686	d Caribou Trl (9909-	\$165,400	\$24,810		\$140,590		

Friday, January 11, 2013

Page 32 of 51

D	Proposition	Category	Location	FYTotal	FY2013	FY2014	FY2015	FY2016	FY2017
unc	cil District	10							
	Lakemere 9940) A83		d Crestwick Dr (9806-	\$304,500	\$45,675		\$258,825		
			Summary	for 'Category' = Alle	y Reconstruction	(11 detail records,)		
			Sum	\$2,620,500	\$393,075		\$2,227,425		
	Intergovernm	ental Partnersh	ip						
	LBJ at Sk	illman Interchange		\$1,714,300				\$1,714,300	
			Summary	for 'Category' = Inte	ergovernmental Pa	artnership (1 detail	record)		
			Sum	\$1,714,300				\$1,714,300	
	Street Recons	struction - Local							
	Carthage (13300 blo	Ln from Chandler Dock)	r to Buckingham Rd	\$317,600		\$47,640		\$269,960	
	Chandler to 13100	Dr from Carthage Lr	n to Carthage Ln 12900	\$1,095,300		\$164,295		\$931,005	
	Heatherda	ale from Dove Mead	ow to Abrams	\$693,700		\$104,055		\$589,645	
	Dahman (Cir from Church Rd t	o end of pavement	\$228,800		\$34,320		\$194,480	
			Summary	for 'Category' = Stre	eet Reconstruction	n - Local (4 detail i	records)		
			Sum	\$2,335,400		\$350,310		\$1,985,090	
	Street Resurfa	acing							
	Campane	lla Dr from Rialto Dr	To TI Blvd	\$245,800				\$245,800	
	Parkshire Clayshire,		Danashire, Debshire,	\$371,200				\$371,200	
	Merriman	Pkwy from Hyde Pa	rk Dr to Sedgewick Dr	\$174,300	\$174,300				
	Clearwate	er from Boundbrook	to Woodbrook	\$130,500				\$130,500	
	Rialto Dr f	from Glen Regal Dr	to Bunche Dr	\$73,000				\$73,000	
	Glen Reg	al Dr from Rialto Dr	To Hallum St	\$149,700		\$149,700			
	Ferndale	Rd from Walnut Hill	Ln to Vistadale Dr	\$636,000		\$636,000			

Friday, January 11, 2013

Page 33 of 51

CD	Proposition	Category	Location	FYTotal	FY2013	FY2014	FY2015	FY2016	FY2017
Counc	cil District	10							
	Ferndale	Rd from Shoreview to	o NW Highway	\$91,500		\$91,500			
	Ferndale	Rd from Linkwood to	Longmont	\$66,700		\$66,700			
			Summary f	for 'Category' = Str	eet Resurfacing	(9 detail records)			
			Sum	\$1,938,700	\$174,300	\$943,900		\$820,500	
	Trails								
		e Hill Trail from Gofort the Jules Muchart Ar		\$1,200,000		\$180,000		\$1,020,000	
	Lake Hig to Skillm		White Rock Creek Trail	\$1,600,000		\$240,000		\$1,360,000	
			Summary t	or 'Category' = Tra	ils (2 detail reco	rds)			
			Sum	\$2,800,000		\$420,000		\$2,380,000	
		Summary for '	Proposition' = Street and	Transportation (28	detail records)				
		Sum		\$11,598,700	\$595,845	\$1,714,210	\$2,388,755	\$6,899,890	
Summ	ary for $'CD' = 10$ (44 detail records)							
Sum				\$16,054,800	\$595,845	\$1,714,210	\$2,388,755	\$7,568,305	\$3,787,685

Friday, January 11, 2013

Page 34 of 51

CD	Proposit	ion	Category	Location	FYTotal	FY2013	FY2014	FY2015	FY2016	FY2017
Counc	il District	1.	1							
Flo	ood Prote	ction	and Storm I	D rainage						
	Erosion (Contr	col							
	Ando 164)		Bonner Park Site 1	- hike & bike trail (WRC	\$231,400				\$34,710	\$196,690
	Club	house	Circle 6523 and 65	27	\$114,300				\$17,145	\$97,155
	Sprii	ng Vall	ey 8444		\$297,100				\$44,565	\$252,535
	Page	ewood	10553		\$29,700				\$4,455	\$25,245
	Sprii	ng Gro	ve 13316		\$74,000				\$11,100	\$62,900
	Kala	ıni 632	3		\$79,100				\$11,865	\$67,235
	Kiow	va Parl	way Hike and Bike	Trail	\$82,300				\$12,345	\$69,955
	Burr	ninglog	13156		\$68,600				\$10,290	\$58,310
	Roya	al Lane	e 7832 and 7920		\$493,600				\$74,040	\$419,560
				Summary f	or 'Category' = Ero	sion Control (9 de	etail records)			
				Sum	\$1,470,100				\$220,515	\$1,249,585
			Summary for '	Proposition' = Flood Prote	ection and Storm Dr	ainage (9 detail re	ecords)			
			Sum		\$1,470,100				\$220,515	\$1,249,585
Stı	reet and T	[ran	sportation							
	Alley Rec	consti	ruction							
		tershire 9) A87:		nd Eudora Dr (7109-	\$273,400	\$41,010		\$232,390		
			Or (12109-12323) A 136) A8887	nd Madeleine Cir	\$290,300	\$43,545		\$246,755		
		endale 0) A89		nd Royalton Dr (6456-	\$156,900	\$23,535		\$133,365		
		endale 5) A890	Ave (6404-6474) A 67	nd Royal Ln (6405-	\$229,200	\$34,380		\$194,820		

Friday, January 11, 2013

Page 35 of 51

CD	Proposition	Category	Location	FYTotal	FY2013	FY2014	FY2015	FY2016	FY2017
Counc	il District 1.	1							
	Lavendale 6339) A899		And Royal Ln (6121-	\$265,900	\$39,885		\$226,015		
	Lafayette V (6206-6262		nd Prestoncrest Ln	\$183,800	\$27,570		\$156,230		
	Lavendale 7047) A878		And Royal Ln (6907-	\$295,300	\$44,295		\$251,005		
	Azalea Ln A8773	(7107-7239) And C	Currin Dr (7106-7238)	\$258,700	\$38,805		\$219,895		
	Lavendale 6338) A894	,	And Azalea Ln (6118-	\$292,400	\$43,860		\$248,540		
	Knollview [7115) A924		And Tophill Cir (7105-	\$143,500	\$21,525		\$121,975		
	Churchill W 12361) A88		nd Hillcrest Rd (12361-	\$90,700	\$13,605		\$77,095		
	Crest Broo (11402-114) And Parkchester Dr	\$343,700	\$51,555		\$292,145		
	Delmeta D 6950) A924		Quarterway Dr (6810-	\$296,800	\$44,520		\$252,280		
	Azalea Ln A8946	(6121-6339) And F	Royalton Dr (6142-6342)	\$253,900	\$38,085		\$215,815		
	Midbury Dr 7847) A875		Northaven Rd (7807-	\$129,000	\$19,350		\$109,650		
			Summary f	or 'Category' = All	ey Reconstruction	(15 detail records)		
			Sum	\$3,503,500	\$525,525		\$2,977,975		
	Intergovernme	ental Partnersh	ip						
		ey Rd from Coit Ro trian improvements	d to Goldmark sidewalk	\$153,100		\$153,100			
			Summary f	or 'Category' = Int	ergovernmental P	artnership (1 detail	record)		
			Sum	\$153,100		\$153,100			
	Sidewalk Impr	ovements							

Friday, January 11, 2013

Page 36 of 51

CD	Proposition	Category	Location	FYTotal	FY2013	FY2014	FY2015	FY2016	FY2017
Counc	cil District	11							
	Cypress Hill (east		a Dr to south of Liberty	\$110,200	\$16,530	\$93,670			
	Hughes L Linden Li		Vay to the alley north of	\$137,800	\$20,670	\$117,130			
			Summary f	or 'Category' = Sid	ewalk Improveme	nts (2 detail record	ls)		
			Sum	\$248,000	\$37,200	\$210,800			
	Street Recon	struction - Local							
	Trails En	d from Berry Trl to Ar	apaho Rd	\$1,427,500		\$214,125		\$1,213,375	
	Spring G	rove from Alpha to Co	oit	\$2,255,500		\$338,325		\$1,917,175	
	Southvie	w Ln From Coit Rd To	o Blossomheath Ln	\$481,900		\$72,285		\$409,615	
	Red Ferr	Ln From Coit Rd To	Blossomheath Ln	\$601,200		\$90,180		\$511,020	
	Berry Tra	ail from Preston Rd to	Copperhill Dr	\$753,300		\$112,995		\$640,305	
			Summary f	or 'Category' = Stre	eet Reconstruction	n - Local (5 detail re	ecords)		
			Sum	\$5,519,400		\$827,910		\$4,691,490	
	Street Recon	struction - Thoro	ughfare						
	Merit fror	n Park Central to Clo	dus Fields	\$1,052,700		\$157,905		\$894,795	
			Summary f	or 'Category' = Stre	eet Reconstruction	n - Thoroughfare (1	detail record)		
			Sum	\$1,052,700		\$157,905		\$894,795	
	Street Resurf	facing							
	White Ro	se Trl from end of pa	vement to Trails End Dr	\$100,100					\$100,100
	Hillcrest I	Rd from Northaven to	Currin Drive	\$164,900			\$164,900		
	Royal Cro	est Dr from W Ricks (Cir to Preston Rd	\$263,400					\$263,400
	Grayport	Dr from Harvest Gler	n Dr to Woodbriar Dr	\$122,200		\$122,200			
		m Peyton to Coit		\$786,700	\$786,700				
	•	,		. ,	. ,				

Friday, January 11, 2013

Page 37 of 51

CD	Proposition	Category	Location	FYTotal	FY2013	FY2014	FY2015	FY2016	FY2017
Counc	cil District 1	1							
	Meanderir Rd	ng Way from Spring	Valley Rd to Belt Line	\$654,300				\$654,300	
	Rolling Vis Dr	sta Dr from Woodbri	ar Dr to Harvest Glen	\$168,900				\$168,900	
	Tibbs St fr	om Royal Ln to W F	Ricks Cir	\$206,900					\$206,900
	Clodus Fie	elds Rd from Merit F	Rd to Coit Rd	\$171,100				\$171,100	
	Churchill V	Way from Whitley to	Preston	\$119,300				\$119,300	
	Blossomh	eath Ln from Coit R	d to Kit Ln	\$103,000	\$103,000				
	Forest Ln	from Preston Haver	n Dr to High Forest Dr	\$273,800		\$273,800			
		e Dr from Spring Va (14100 block)	lley Rd to end of	\$60,100		\$60,100			
	Meanderir Rd	ng Way from Birchw	ood Dr to Spring Valley	\$207,400				\$207,400	
	Emeraldw Rd	ood Dr from Harves	t Glen Dr to Belt Line	\$45,500		\$45,500			
			Summary	for 'Category' = St	reet Resurfacing	(15 detail records)			
			Sum	\$3,447,600	\$889,700	\$501,600	\$164,900	\$1,321,000	\$570,400
	Target Neighl	borhood							
	Hughes La	ane from Churchill V	Vay to Lafayette Way	\$814,300	\$122,145		\$692,155		
			Summary	for 'Category' = Ta	arget Neighborho	od (1 detail record)	ı		
			Sum	\$814,300	\$122,145		\$692,155		
		Summary for	'Proposition' = Street and	d Transportation (40) detail records)				
		Sum		\$14,738,600	\$1,574,570	\$1,851,315	\$3,835,030	\$6,907,285	\$570,400
Summ	ary for 'CD' = 11 (49	9 detail records)							
Sum				\$16,208,700	\$1,574,570	\$1,851,315	\$3,835,030	\$7,127,800	\$1,819,985

Friday, January 11, 2013

Page 38 of 51

CD	Proposition	Category	Location	FYTotal	FY2013	FY2014	FY2015	FY2016	FY2017
Counc	eil District	12							
Flo	ood Protectio	n and Storm I	Drainage						
	Erosion Cont	rol							
	Squaw Va	alley 17628		\$91,400				\$13,710	\$77,690
	Country E Quail Hol	Brook Pond between low Rd	Park Grove Ln and	\$40,000				\$6,000	\$34,000
			Summary t	or 'Category' = Er	osion Control (2 de	etail records)			
			Sum	\$131,400				\$19,710	\$111,690
	Flood and Sto	orm Drainage							
	McKamy	Swale from Maplesh	ade Ln to Villa Rd	\$1,309,800	\$1,309,800				
			Summary t	or 'Category' = Flo	ood and Storm Dra	inage (1 detail reco	ord)		
			Sum	\$1,309,800	\$1,309,800				
		Summary for '	Proposition' = Flood Prote	ection and Storm L	• •	ecords)			
		Sum		\$1,441,200	\$1,309,800			\$19,710	\$111,690
Stı	reet and Trai	nsportation							
	Alley Recons	truction							
	Country E	Brook Dr (4204-4328)	A10502	\$270,300	\$40,545		\$229,755		
	Clearhave 7279) A9		nd Alto Caro Dr (7249-	\$125,100	\$18,765		\$106,335		
	Claren Ct A10634	(7114-7122) And Ju	di Ct (7104-7112)	\$162,500	\$24,375		\$138,125		
	Chattingto (7524-762	on Dr (7507-7625) Ai 24) A9309	nd Woodstone Ln	\$185,300	\$27,795		\$157,505		
		on Dr (7403-7439) Ai 5115) A9290	nd Meandering Pl	\$180,300	\$27,045		\$153,255		
	Blue Mes 17726) A		d Hillcrest Rd (17702-	\$182,300	\$27,345		\$154,955		

Friday, January 11, 2013

Page 39 of 51

CD	Proposition	Category	Location	FYTotal	FY2013	FY2014	FY2015	FY2016	FY2017
Counc	il District 12	2							
	Daybreak I 2612) A103		d Harbinger Ln (2304-	\$429,800	\$64,470		\$365,330		
	Arapaho R A9260	d (7630-7630) And	El Padre (7707-7707)	\$188,800	\$28,320		\$160,480		
	Amberwoo (6401-6535		9) And Wickerwood Dr	\$347,000	\$52,050		\$294,950		
	Alto Caro I 7446) A916	,	Clearhaven Dr (7306-	\$260,200	\$39,030		\$221,170		
	Caulfield D (6904-7000		Spanky Branch Ct	\$203,500	\$30,525		\$172,975		
		dow Dr (3403-3523 3-17923) A11583) And Meadowchase	\$230,100	\$34,515		\$195,585		
	Kingsridge (2304-2516	Dr (2307-2627) Ar 6) A10345	nd Silverthorne Dr	\$421,900	\$63,285		\$358,615		
	La Avenida A9187	n Dr (7505-7607) A	nd Meandering Way	\$183,800	\$27,570		\$156,230		
	La Avenida 7748) A918		nd La Bolsa Dr (7616-	\$322,500	\$48,375		\$274,125		
	La Cabeza A9118	(7707-7765) And \$	Scotia (7702-7718)	\$176,800	\$26,520		\$150,280		
	La Cosa D 7747) A926		Chalkstone Dr (7605-	\$423,900	\$63,585		\$360,315		
	La Cosa D 7746) A92		El Padre Ln (7706-	\$156,000	\$23,400		\$132,600		
	La Cosa D 7997) A920		Fallmeadow Ln (7931-	\$296,800	\$44,520		\$252,280		
	La Manga 7764) A91		d La Cabeza Dr (7708-	\$178,500	\$26,775		\$151,725		
	Indian Spri 7652) A93		9) And Tophill Ln (7614-	\$177,000	\$26,550		\$150,450		
		w Dr (7008-7028) <i>F</i> 956) A9298	And Knollview Dr	\$149,800	\$22,470		\$127,330		

Friday, January 11, 2013

Page 40 of 51

CD	Proposition	Category	Location	FYTotal	FY2013	FY2014	FY2015	FY2016	FY2017
Counc	ril District 12	2							
	Spring Cre (7927-793		32) And Fallmeadow Ln	\$86,500	\$12,975		\$73,525		
	Park Grove (4007-413		And Kirkmeadow Ln	\$302,500	\$45,375		\$257,125		
	Roundrock 7820) A927		nd Briaridge Rd (7708-	\$182,000	\$27,300		\$154,700		
	Rustic Vall (7104-7132	ey Dr (7238-7420) 2) A9142	And Echo Bluff Dr	\$409,600	\$61,440		\$348,160		
	Seedling L 2519) A103	n (2304-2524) And 364	Old Mill Rd (2311-	\$353,100	\$52,965		\$300,135		
	Spring Cre (7906-7916		22) And Hillfawn Cir	\$147,600	\$22,140		\$125,460		
	Timber Cre (6002-6030		And Gentle Knoll Ln	\$153,600	\$23,040		\$130,560		
	Townsley (Ct (17203-17215) A	9648	\$108,000	\$16,200		\$91,800		
	Tree Shade (5901-5923	ow Trl (5902-5942) 3) A10769	And Flintshire Ct	\$244,900	\$36,735		\$208,165		
		Dr (14907-14957) 944) A9299	And Knollview Dr	\$249,500	\$37,425		\$212,075		
	Hillcrest Ro 7011) A10		nd Bremerton Dr (7003-	\$133,000	\$19,950		\$113,050		
	Gray Wolf 6247) A106		d Bentwood Trl (6211-	\$169,600	\$25,440		\$144,160		
	Harbinger I 2424) A103		d Kingsridge Dr (2308-	\$215,100	\$32,265		\$182,835		
		w Ln (7612-7668) A 300) A9273	and Meandering Way	\$220,400	\$33,060		\$187,340		
	El Padre Li 7746) A92		El Santo Ln (7706-	\$156,400	\$23,460		\$132,940		
	Harbinger I 2624) A103		d Kingsridge Dr (2504-	\$214,700	\$32,205		\$182,495		
	Duffield Dr 17222) A99		Earthwind Dr (17134-	\$136,500	\$20,475		\$116,025		

Friday, January 11, 2013

Page 41 of 51

CD	Proposition	Category	Location	FYTotal	FY2013	FY2014	FY2015	FY2016	FY2017
Counc	il District	12							
	Earthwind 6101) A95		And Campbell Rd (6001-	\$508,200	\$76,230		\$431,970		
		ad Dr (5310-5420) <i>F</i> 23) A18125	And Harbor Town Dr	\$181,200	\$27,180		\$154,020		
	Tophill Ln A9302	(7405-7449) And L	ynworth Dr (7408-7444)	\$165,800	\$24,870		\$140,930		
	Hilton Hea 4724) A10		And River Hill Cir (4708-	\$159,900	\$23,985		\$135,915		
	Hillcrest F 6930) A10		nd Blue Mesa Dr (6926-	\$129,500	\$19,425		\$110,075		
	Hillfawn C 7992) A92		Woodstone Ln (7938-	\$135,200	\$20,280		\$114,920		
			Summary f	or 'Category' = Alle	ey Reconstruction	(45 detail records)		
			Sum	\$10,015,000	\$1,502,250		\$8,512,750		
	Complete Str	eet							
		reek Drive Arapaho n and traffic calming		\$271,800	\$40,770	\$231,030			
			Summary f	or 'Category' = Co	mplete Street (1 d	etail record)			
			Sum	\$271,800	\$40,770	\$231,030			
	Intergovernm	ental Partnersh	ip						
	Keller Spr	rings / Preston / We	stgrove	\$306,100		\$306,100			
			Summary f	or 'Category' = Inte	ergovernmental Pa	artnership (1 detai	l record)		
			Sum	\$306,100		\$306,100			
	Sidewalk Imp	provements							
	Sidewalk	Improvements Distr	ict 12	\$7,800		\$7,800			
		·		or 'Category' = Sic	dewalk Improveme	nts (1 detail recor	d)		
			Sum	\$7,800		\$7,800			

Friday, January 11, 2013

Page 42 of 51

D.	Proposition	Category	Location	FYTotal	FY2013	FY2014	FY2015	FY2016	FY2017
ounc	ril District	12							
	Street Recons	struction - Thoro	oughfare						
		Rd from Wester Way		\$615,800		\$92,370		\$523,430	
	Timerest i	tu nom wester way	-	for 'Category' = Stre	et Reconstruction		(detail record)	ψ323,430	
			Sum	\$615,800	et Neconstruction	\$92,370	detail record)	\$523,430	
	Street Resurf	acina	Sum						
	· ·		Odka Danasa Di	#205.000		# 205.000			
		Ln from Davenport F		\$225,900		\$225,900			
	Squaw Va Butte Dr	alley from End of Pav	vement to Crested	\$124,700					\$124,700
	Coolglen pavement	Dr from Meadowcree	ek Dr to end of	\$105,700				\$105,700	
	Camille A	ve from Davenport to	o Cansler	\$175,500				\$175,500	
	Windy Rid Downs Di	dge Dr from Meadow	creek Dr to Arbor	\$137,000					\$137,000
	Earlport D	or from Roundrock R	d to Winterwood Ln	\$73,400		\$73,400			
	Tomlinson	n St from Graystone	Dr to Meandering Way	\$98,200					\$98,200
	La Cabez	a Dr from Spring Cre	eek Rd To Querida Ln	\$122,900					\$122,900
	Leavalley	Dr from Hillwood Ln	to Winterwood Ln	\$53,200					\$53,200
	Selecmar	n Dr from La Sobrina	Dr to Foxworth Dr	\$37,000					\$37,000
	Misty Trl f	from Golden Creek R	Rd to Warm Mist Ln	\$85,300				\$85,300	
			Summary t	for 'Category' = Stre	eet Resurfacing (1	11 detail records)			
			Sum	\$1,238,800		\$299,300		\$366,500	\$573,000
	Trails								
	Trail from	Timberglen Park to	Barry Barker Park	\$2,081,700		\$312,255		\$1,769,445	
			Summary t	for 'Category' = Trai	ils (1 detail record	d)			
			Sum	\$2,081,700		\$312,255		\$1,769,445	

Friday, January 11, 2013

Page 43 of 51

CD	Proposition	Category	Location	FYTotal	FY2013	FY2014	FY2015	FY2016	FY2017		
Counc	cil District 1	2									
Summary for 'Proposition' = Street and Transportation (61 detail records)											
		Sum		\$14,537,000	\$1,543,020	\$1,248,855	\$8,512,750	\$2,659,375	\$573,000		
Summ	ary for 'CD' = 12 (64	4 detail records)									
Sum				\$15,978,200	\$2,852,820	\$1,248,855	\$8,512,750	\$2,679,085	\$684,690		

Friday, January 11, 2013

Page 44 of 51

7 1	-	Category	Location	FYTotal	FY2013	FY2014	FY2015	FY2016	FY2017
ouncu	l District	13							
Stre	eet and Tran	sportation							
	Alley Petition	l							
		veen Hurley Way and urg Road to "T" alley	d Lenel Place from south of Walnut Hill	\$202,000	\$30,300		\$171,700		
			Summary fo	or 'Category' = Alle	y Petition (1 detai	l record)			
			Sum	\$202,000	\$30,300		\$171,700		
	Alley Reconst	truction							
		Or (5209-5439) And F 38) A8974	Preston Haven Dr	\$296,400	\$44,460		\$251,940		
	Deep Vall (3911-395	ley Dr (3920-3980) A 51) A5561	nd Clear Cove Ln	\$318,700	\$47,805		\$270,895		
		Dr (12112-12132) A 16) A5324	nd High Mesa Dr	\$81,700	\$12,255		\$69,445		
	Lennox Li 4611) A3 ²	n (10545-10615) And 111	d Isabella Ln (4611-	\$134,300	\$20,145		\$114,155		
	Chapel D (3111-325) And Timberview Rd	\$349,000	\$52,350		\$296,650		
	Brookviev 4533) A30	v Dr (4400-4538) And 086	d Gloster Rd (4407-	\$295,500	\$44,325		\$251,175		
	Boca Bay 4264) A58		Shady Bend Dr (4110-	\$376,600	\$56,490		\$320,110		
	Caruth Bl 7542) A38	vd (7403-7543) And 380	Colgate Ave (7402-	\$241,000	\$36,150		\$204,850		
	Beauty Lr A5447	n (10804-11030) And	Royal Ln (3461-3461)	\$317,200	\$47,580		\$269,620		
	Catamore 3162) A1		d Flowerdale Ln (3112-	\$195,800	\$29,370		\$166,430		
		sh Dr (3809-3951) A 48) A5588	nd Goodfellow Dr	\$305,800	\$45,870		\$259,930		

Friday, January 11, 2013

Page 45 of 51

CD	Proposition	n Category	Location	FYTotal	FY2013	FY2014	FY2015	FY2016	FY2017
Counci	il District	13							
	Allencre 4918) A		and Nashwood Ln (4808-	\$274,000	\$41,100		\$232,900		
	Allencre 4719) A	est Ln (4608-4732) A A5246	and Forest Ln (4609-	\$209,400	\$31,410		\$177,990		
		Gables Dr (3608-3660 3675) A5411)) And Pallos Verdas Dr	\$186,000	\$27,900		\$158,100		
	Cedar E	Bend Dr (12317-1241	17) A5499	\$191,900	\$28,785		\$163,115		
			Summary	for 'Category' = Alle	ey Reconstruction	(15 detail records	s)		
			Sum	\$3,773,300	\$565,995		\$3,207,305		
	Street Reco	nstruction - Loca	al						
	Aberde	en Ave From Prestor	n Rd To Tulane St	\$909,100		\$136,365		\$772,735	
	Weebu	rn from Marsh to Mid	Pines	\$752,100		\$112,815		\$639,285	
			Summary	for 'Category' = Str	eet Reconstruction	n - Local (2 detail	records)		
			Sum	\$1,661,200		\$249,180		\$1,412,020	
	Street Resul	rfacing							
	Silverto	on from Dennis to Ca	raway	\$124,600					\$124,600
	Shady I	Bend from Midway to	Haydale	\$205,900					\$205,900
	Dale Cr	rest from Walnut Hill	to Citation	\$70,100		\$70,100			
	Park La	ane from Thackery St	t to Hillcrest Rd	\$171,400				\$171,400	
	Regent	from Webb Chapel t	to Countess	\$239,500				\$239,500	
	Park La	ane from Tulane St to	Edgemere Rd	\$162,600				\$162,600	
	Carawa	ay from Latham to No	orthaven	\$304,000				\$304,000	
	Marquis	s from Norcross to Re	oyal	\$227,600					\$227,600
	Pensive	e from Walnut Hill to	Merrell	\$327,900				\$327,900	
	Edgeme	ere from Park Lane to	o Prestonshire	\$141,700		\$141,700			

Friday, January 11, 2013

Page 46 of 51

CD	Proposition	Category	Location	FYTotal	FY2013	FY2014	FY2015	FY2016	FY2017
Coun	cil District 13								
	Countess fro Regent	om Camelot to end	d of pavement north of	\$381,200		\$381,200			
	Royal Club f	rom Merrell to Re	gent	\$270,400				\$270,400	
	Duchess fro	m Royal Club to M	1arquis	\$181,100		\$181,100			
	Royal Ln fro	m Marsh Lane to	Cox Lane	\$391,100					\$391,100
	Prestonshire	from Tulane to E	dgemere	\$162,800				\$162,800	
	Channel from	m Royal to Talism	an	\$343,700				\$343,700	
	Stefani Dr fr	om Thackery St to	Hillcrest Rd	\$128,500					\$128,500
	Thackery fro	m Waggoner to R	oyal	\$358,800					\$358,800
	Timberview	from Pensive to W	/ebb Chapel	\$294,800					\$294,800
	Tulane St fro	om Prestonshire L	n to Lupton Dr	\$51,100					\$51,100
	Walnut Hill L Webb Chap		of Dale Crest Dr to	\$345,000					\$345,000
	Harwich fron	n Walnut Hill to Ti	mberview	\$121,700			\$121,700		
	Wonderland	Trl from Northave	en Rd to Peter Pan Dr	\$269,200					\$269,200
	Earlshire fro	m Regent to Roya	d	\$44,100		\$44,100			
	Forest from	High Meadow to J	losey	\$1,277,900		\$1,277,900			
	Norcross fro	m Webb Chapel t	o Cromwell	\$294,500				\$294,500	
			Summary	for 'Category' = Str	eet Resurfacing	(26 detail records)			
			Sum	\$6,891,200		\$2,096,100	\$121,700	\$2,276,800	\$2,396,600
	Target Neighbo	rhood							
	Holly Hill fro	m Phoenix to Pine	eland	\$857,200	\$128,580		\$728,620		
	Phoenix fror	n Fair Oaks to Ho	lly Hill	\$857,200	\$128,580		\$728,620		
			Summary	for 'Category' = Ta	rget Neighborho	od (2 detail records)			
			Sum	\$1,714,400	\$257,160		\$1,457,240		

Friday, January 11, 2013

Page 47 of 51

CD	Proposition	Category	Location	FYTotal	FY2013	FY2014	FY2015	FY2016	FY2017
Coun	cil District	13							
	Trails								
	Northave	n Trail Extension		\$1,710,600		\$256,590		\$1,454,010	
			Summary fo	or 'Category' = Tra	ils (1 detail reco	rd)			
			Sum	\$1,710,600		\$256,590		\$1,454,010	
		Summary for '	'Proposition' = Street and	Transportation (47	detail records)				
		Sum		\$15,952,700	\$853,455	\$2,601,870	\$4,957,945	\$5,142,830	\$2,396,600
Summ	pary for $'CD' = 13 (4)$	7 detail records)							
Sum				\$15,952,700	\$853,455	\$2,601,870	\$4,957,945	\$5,142,830	\$2,396,600

Friday, January 11, 2013

Page 48 of 51

CD	Proposition	Category	Location	FYTotal	FY2013	FY2014	FY2015	FY2016	FY2017
Counc	il District	14							
Flo	ood Protectio	on and Storm I	Drainage						
	Erosion Con	trol							
	Turtle Cr	eek Greenbelt Site 1	- bike trail	\$222,800				\$33,420	\$189,380
			Summary f	or 'Category' = Er	osion Control (1 de	tail record)			
			Sum	\$222,800				\$33,420	\$189,380
		Summary for	'Proposition' = Flood Prote	ection and Storm D	rainage (1 detail re	ecord)			
		Sum		\$222,800				\$33,420	\$189,380
Stı	reet and Tra	nsportation							
	Alley Petition	n							
		ween Hibernia Street oth Street to Boll Street	and McKinney Avenue et	\$94,300	\$14,145		\$80,155		
		ween Hibernia Street et to Worthington Stre	and State Street from eet	\$91,800	\$13,770		\$78,030		
		ween State Street and reet to Boll Street	d Thomas Avenue from	\$91,800	\$13,770		\$78,030		
	Capps D Glencres		Lemmon Ave parallel to	\$146,900	\$22,035		\$124,865		
			Summary f	or 'Category' = All	ey Petition (4 detai	l records)			
			Sum	\$424,800	\$63,720		\$361,080		
	Complete Str	reet							
	Knox froi	m Katy Trail to US 75		\$734,700			\$110,205		\$624,495
	Cedar Sp	orings Ave from Doug	las to Oak Lawn	\$1,154,100			\$173,115		\$980,985
	Greenvill	e from Belmont to Be	II and from Alta to Ross	\$3,673,500	\$551,025		\$3,122,475		
	Greenvill	e Ave Retail Areas		\$820,400			\$123,060		\$697,340

Friday, January 11, 2013

Page 49 of 51

D	Propos	sition	Category	Location	FYTotal	FY2013	FY2014	FY2015	FY2016	FY2017
unci	il Distric	et 1	14							
				Summary fo	or 'Category' = Co	omplete Street (4 a	letail records)			
				Sum	\$6,382,700	\$551,025		\$3,528,855		\$2,302,820
	Street 1	Recons	truction - Thoro	ughfare						
	M	unger B	lvd (N) from Rieger to	o Tremont	\$1,135,500		\$170,325		\$965,175	
				Summary fo	or 'Category' = St	reet Reconstructio	n - Thoroughfare (1 detail record)		
				Sum	\$1,135,500		\$170,325		\$965,175	
	Street 1	Resurfa	acing							
	C	ole from	Harvard to Lee		\$664,700	\$664,700				
	М	cMillan t	from Willis to Montice	ello	\$375,600				\$375,600	
	C	arlisle S	t from Sneed St to N	. Hall St	\$217,600				\$217,600	
	В	owen St	from McKinney Ave	to Turtle Creek	\$260,000		\$260,000			
	М	ain St fr	om Harwood to Lama	ar	\$730,200				\$730,200	
	A	vondale	from Throckmorton t	o Oak Lawn Ave	\$106,900	\$106,900				
	Al	brams R	d from Mockingbird I	∟n to Lange Cir	\$262,300		\$262,300			
	R	oss Ave	from N. Field St to C	crockette St	\$441,000				\$441,000	
		emmon / lvd	Ave from W. Universi	ity Blvd to Bluffview	\$407,700			\$407,700		
	G	aston Av	ve from Loving to 200	0' west of Brendenwood	\$307,300	\$307,300				
	H	askell A	ve from Lemmon to F	Ross	\$395,500			\$395,500		
	М	ockingbi	rd Ln (W) from Mapl	e to Cedar Springs	\$230,300	\$230,300				
	М	cKinney	Ave from Hall to Oa	k Grove	\$246,800				\$246,800	
				Summary fo	or 'Category' = St	reet Resurfacing (13 detail records)			
				Sum	\$4,645,900	\$1,309,200	\$522,300	\$803,200	\$2,011,200	

Friday, January 11, 2013

Page 50 of 51

CD	Proposition	Category	Location	FYTotal	FY2013	FY2014	FY2015	FY2016	FY2017
Counc	cil District 1	4							
		Summary for	'Proposition' = Street an	d Transportation (22 detail records)				
		Sum		\$12,588,900	\$1,923,945	\$692,625	\$4,693,135	\$2,976,375	\$2,302,820
Summ	ary for 'CD' = 14 (23	3 detail records)							
Sum				\$12,811,700	\$1,923,945	\$692,625	\$4,693,135	\$3,009,795	\$2,492,200
Grand	d Total			\$642,000,000	\$36,788,625	\$151,741,525	\$291,772,030	\$101,052,210	\$60,645,610

Friday, January 11, 2013

Page 51 of 51

Memorandum



DATE: January 11, 2013

TO: The Honorable Mayor and Members of the City Council

SUBJECT: Dallas/Fort Worth International Airport Board Nomination/Appointment Process

The Dallas/Fort Worth International Airport Board Nomination/Appointment Process materials will be provided to you by the City Secretary's Office.

A.C. Gonzalez

First Assistant City Manger

CC: Mary K. Suhm, City Manager
Rosa Rios, City Secretary
Thomas P. Perkins, Jr., City Attorney
Craig D. Kinton, City Auditor
Daniel Solis, Administrative Municipal Judge
Ryan S. Evans, Assistant City Manager
Jill A. Jordan, P.E., Assistant City Manager
Forest E. Turner, Assistant City Manager
Joey Zapata, Assistant City Manager
Jeanne Chipperfield, Chief Financial Officer
Frank Librio, Public Information Office
Stephanie Cooper, Assistant to the City Manager Mayor/City Council